#### **AGENDA**

Tulsa County Board of Adjustment Regularly Scheduled Meeting Tuesday July 19, 2022, 1:30 p.m. Williams Tower I 1 West 3rd Street, St. Francis Room

Meeting No. 509

#### INTRODUCTION AND NOTICE TO THE PUBLIC

At this Meeting the Board of Adjustment, in accord with and pursuant to applicable Board of Adjustment Policies and Procedures, will review, consider, discuss, and may take action on, approve, amend, modify, approve with amendment(s) or modification(s), deny, reject, or defer any action on any item listed on this Agenda.

Review and possible approval, approval with modifications, denial or deferral of the following:

**1.** Approval of Minutes of June 21, 2022 (Meeting No. 508)

#### <u>UNFINISHED BUSINESS</u>

#### 2. 2975 - Susan Christensen

<u>Variance</u> from the all-weather parking surface requirement (Section 1340.D), **Location:** 7530 West 41st Street South, Tulsa, OK

#### 3. 2976 - Billy Driver

<u>Variance</u> of the street frontage requirements in an AG district from 30' to 0' (Section 207). <u>Variance</u> of the minimum lot width requirement from 150 ft to permit a lot split in an AG district Tract 2 (Section 330 Table 3)

Location: 13455 East 66th Street North

#### **NEW APPLICATIONS**

Review and possible approval, approval with modifications, denial or deferral of the following:

#### 4. 2980 - Thomas Aleshire

<u>Use Variance</u> to permit Use Unit 15, Other Trades and Services, to allow a Service Establishment business in an AG district (Section 1215); and a <u>Variance</u> from the all-weather parking surface requirement (Section 1340.D).

Location: 9209 East 166th Street North

#### 5. 2981 - Jamie Bowling

<u>Variance</u> to allow a detached accessory building to be located in the side yard in an RE district. (Section 420.2.A-2)

Location: 8387 North 67th East Avenue

### 6. 2982 - Lisa Moser

<u>Use Variance</u> to permit a parrot rescue and rehabilitation center (Use Unit 15) in an RE district (Section 1215); <u>Variance</u> to permit a detached accessory building to exceed 750 square feet in the RE district (Section 240); <u>Variance</u> to allow a detached accessory building to be located in the side yard in an RE district. (Section 420.2.A-2)

Location: 7403 North 129th East Avenue

#### 7. 2983 - Esmerelda Duarte

<u>Special Exception</u> to permit a single-wide mobile home in an RS district (Section 410)

Location: 6706 North Victor Avenue

#### 8. 2984 - Brian Brady

<u>Variance</u> to permit a detached accessory building in the RS district to be greater than 750 sf of floor area (Section 240.2.E)

**Location:** 5723 South 35th West Avenue

#### 9. 2985 - Thomas Lueb

<u>Use Variance</u> to allow Use Unit 11, Offices and Studios, to permit a laser and engraving studio in an AG District (Sec.1211)

Location: 7940 North 88th East Avenue

#### **OTHER BUSINESS**

#### **NEW BUSINESS**

#### **BOARD MEMBER COMMENTS**

#### <u>ADJOURNMENT</u>

If you require special accommodations pursuant to the Americans with Disabilities Act, please call 918-584-7526.

**NOTE**: Exhibits, Petitions, Pictures, etc., presented to the Board of Adjustment may be received and deposited in case files to be maintained at the Tulsa Planning Office at INCOG. *All electronic devices must be silenced* during the Board of Adjustment meeting.

<u>NOTE</u>: This agenda is for informational purposes only and is not an official posting. Please contact the Tulsa Planning Office at 918-584-7526 if you require an official posted agenda.



Case Number: CBOA-2975

**Hearing Date: 07/19/2022 1:30 PM** 

# Case Report Prepared by:

Jay Hoyt

# Owner and Applicant Information:

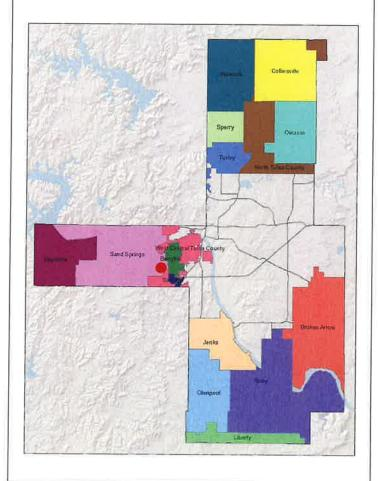
**Applicant:** Susan Christensen

**Property Owner: CHRISTENSEN,** 

JONATHAN M & SUSAN M

<u>Action Requested</u>: Use Variance to allow outdoor storage of boats and recreational vehicles (Use Unit 23; Storage, Not Elsewhere Classified) in an AG district (Section 1223) <u>Approved at 06/21/22 CBOA meeting</u>; and a Variance from the all-weather parking surface requirement (Section 1340.D),

# **Location Map:**



#### **Additional Information:**

Present Use: Mobile Home

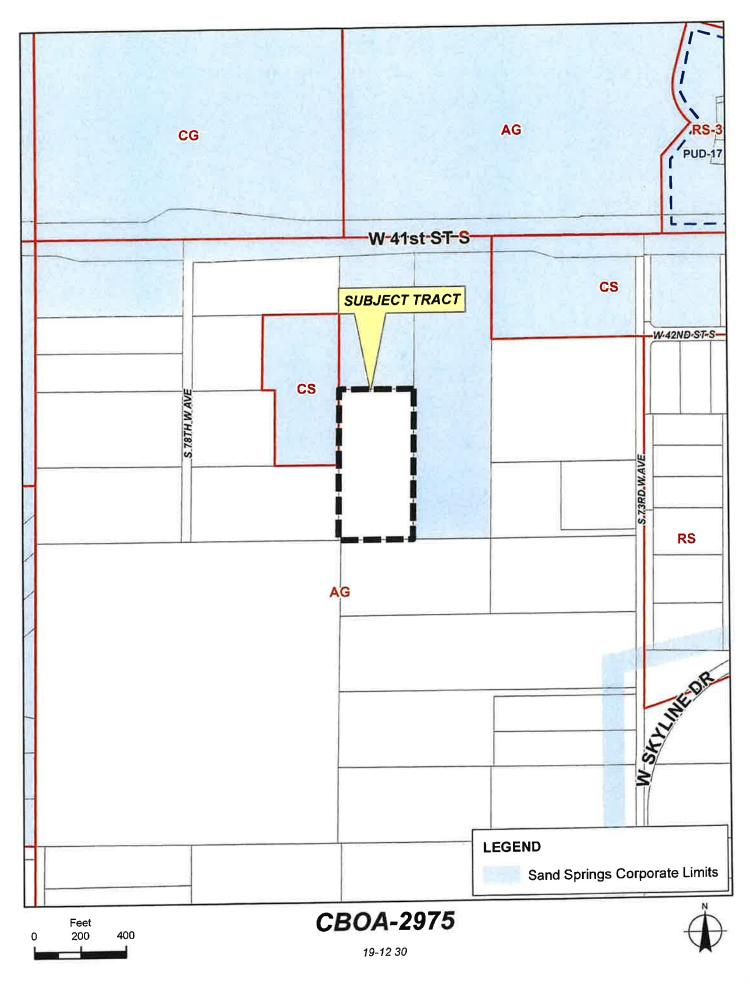
Tract Size: 5 acres

**Location: 7530 W 41 ST S** 

**Present Zoning: AG** 

Fenceline/Area: Sand Springs

Land Use Designation: Residential



# TULSA COUNTY BOARD OF ADJUSTMENT CASE REPORT

TRS: 9230 CASE NUMBER: CBOA-2975

CZM: 45 CASE REPORT PREPARED BY: Jay Hoyt

**HEARING DATE:** 07/19/2022 1:30 PM

**APPLICANT:** Susan Christensen

**ACTION REQUESTED:** Use Variance to allow outdoor storage of boats and recreational vehicles (Use Unit 23; Storage, Not Elsewhere Classified) in an AG district (Section 1223) Approved at 06/21/22 CBOA Meeting; and a Variance from the all-weather parking surface requirement (Section 1340.D),

**LOCATION:** 7530 W 41 ST S **ZONED:** AG

**FENCELINE:** Sand Springs

PRESENT USE: Mobile Home TRACT SIZE: 5 acres

LEGAL DESCRIPTION: S/2 W/2 W/2 NE NW SEC 30 19 12 5AC,

#### **RELEVANT PREVIOUS ACTIONS:**

**Subject Property:** None Relevant

**ANALYSIS OF SURROUNDING AREA:** The subject tract is currently AG and is use as a single family residence. It is surrounded to the north, south, east and partially to the west by AG zoned properties. CS zoned properties also exist along the northwester portion of the subject lot.

### **STAFF COMMENTS:**

The applicant is before the Board requesting a *Use Variance* to allow Outdoor Storage of boats and recreational vehicles (Use Unit 23; Storage, Not Elsewhere Classified) in an AG district (Section 1223), which was approved by the Board at the 06/21/2022 meeting; and a *Variance* from the all-weather parking surface requirement (Section 1340.D).

The applicant submitted the following statement: "Subject property receives runoff from the adjacent property to the south. Removal of topsoil and addition of commercially compacted gravel on subject property will provide absorption of water and prevent runoff. There is a paved road to the entrance of proposed open storage lot."

If inclined to approve, the Board may consider any condition it deems necessary and reasonably related to the request to ensure the proposed use of the land is compatible with and non-injurious to the surrounding area.

#### **SAMPLE MOTION:**

"Move to \_\_\_\_\_ (approve/deny) a Use Variance to allow Outdoor Storage of boats and recreational vehicles (Use Unit 23; Storage, Not Elsewhere Classified) in an AG district (Section 1223); and a Variance from the all-weather parking surface requirement (Section 1340.D).

Per the Conceptual Plan(s) shown on page(s) of the agenda packet.	
Subject to the following conditions, if any:	_•
Finding the hardship to be .	

Finding by reason of extraordinary or exceptional conditions or circumstances, which are peculiar to the land, structure or building involved, the literal enforcement of the terms of the Code would result in unnecessary hardship; that such extraordinary or exceptional conditions or circumstances do not apply generally to other property in the same use district; and that the variance to be granted will not cause substantial detriment to the public good or impair the purposes, spirit, and intent of the Code, or the Comprehensive Plan."



Feet 0 200 400



CBOA-2975

19-12 30

Note: Graphic overlays may not precisely align with physical features on the ground.

Aerial Photo Date: 2020/2021





Feet 0 50 100



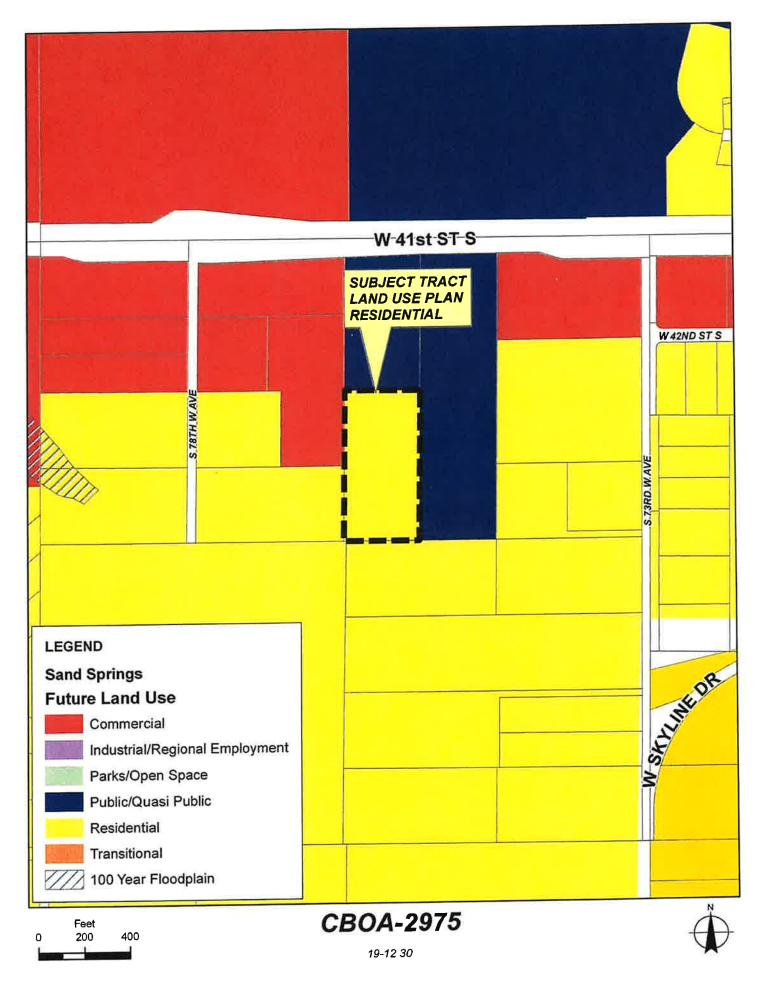
CBOA-2975

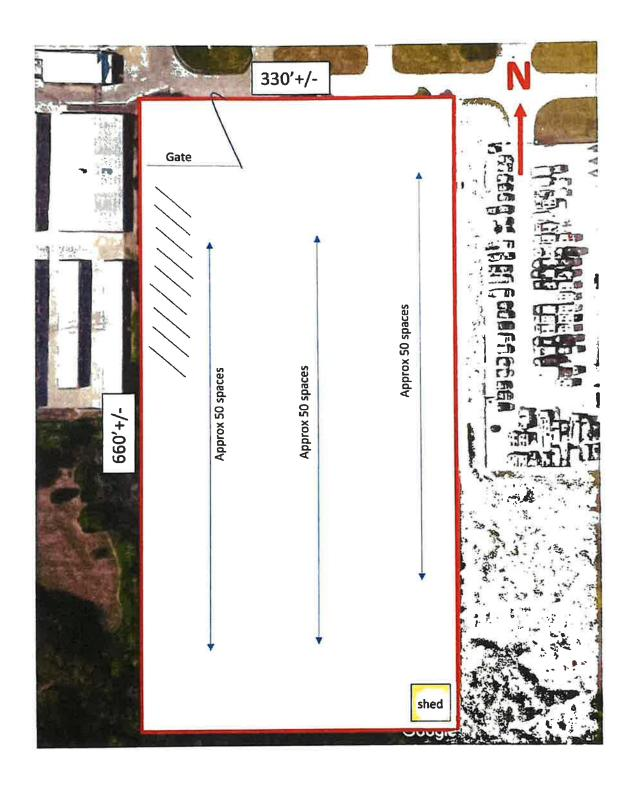
19-12 30


Note: Graphic overlays may not precisely align with physical features on the ground.

Aerial Photo Date: 2020/2021











Case Number: CBOA-2976

Hearing Date: 07/19/2022 1:30 PM

Continued from 6/21/22

# Case Report Prepared by:

Jay Hoyt

# **Owner and Applicant Information:**

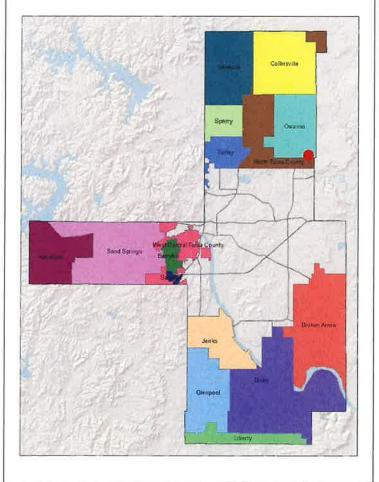
**Applicant:** Billy Driver

**Property Owner: DRIVER, BILLY D AND** 

**MONA C** 

Action Requested: Variance of the street frontage requirements in an AG district from 30' to 0' Tract 1(Section 207). Variance of the minimum lot width requirement from 150 feet to permit a lot split in an AG district. Tract 2(Section 330 Table 3)

## **Location Map:**



# **Additional Information:**

**Present Use:** Residential

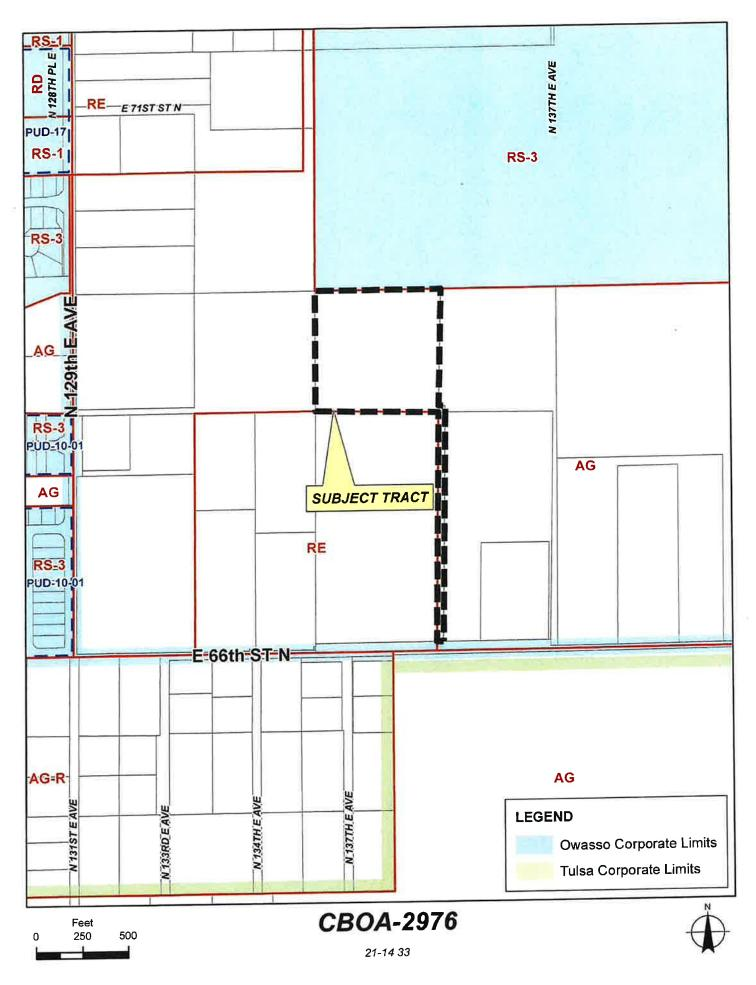
Tract Size: 11.05 acres

**Location: 13455 E 66 ST N** 

**Present Zoning: AG** 

Fenceline/Area: Owasso

**Land Use Designation:** Residential



# TULSA COUNTY BOARD OF ADJUSTMENT CASE REPORT

**TRS:** 1433

**CASE NUMBER: CBOA-2976** 

**CZM:** 18

**CASE REPORT PREPARED BY:** Jay Hoyt

**HEARING DATE:** 07/19/2022 1:30 PM

**APPLICANT:** Billy Driver

**ACTION REQUESTED:** Variance of the street frontage requirements in an AG district from 30' to 0' Tract 1(Section 207). Variance of the minimum lot width requirement from 150 feet to permit a lot split in an AG district. Tract 2(Section 330 Table 3)

**LOCATION: 13455 E 66 ST N** 

ZONED: AG

**FENCELINE**: Owasso

**PRESENT USE:** Residential

TRACT SIZE: 11.05 acres

**LEGAL DESCRIPTION:** SW NE SW & S35 W35 SE NE SW & W35 E/2 SE SW LESS S50 THEREOF FOR RD SEC 33 21 14 11.049ACS, MINGO HOLINESS ASSEMBLY OF GOD CHURCH

**RELEVANT PREVIOUS ACTIONS:** None Relevant

**ANALYSIS OF SURROUNDING AREA:** The subject tract is zoned AG with AG zoning to the west and east, RS-3 zoning (Owasso) to the north and RE zoning to the south.

#### **STAFF COMMENTS:**

The applicant is before the Board requesting a Variance of the street frontage requirments in a AG district from 30 ft to 0 ft (Section 207) and a Variance of the minimum lot width in the AG district to permit a lot split. (Section 330, Table 3)

As shown on the plans provided by the applicant, they propose to split the existing lot into two lots of 8.1 and 3.0 acres in size. Access to the lots would be per the 35 ft wide segment of the existing lot that extends to E 66<sup>th</sup> St N.

The applicant provided the following statement "We are hoping to acquire a lot split from Tulsa County with an easement variance on our property that our son and family currently lives. There is no easement property available for purchase.

The high cost of housing or land for a modular home seemed to be out of reach for them. If we can deed them a piece of our land at no cost to them makes it affordable for a modular permanent home and have our son near by to help us stay on the property as long as possible during our old age. We are in our seventies.

We also want to deed our other two children a fair and equal part of the property after we have passed."

If inclined to approve, the Board may consider any conditions it deems necessary and reasonably related

Finding the hardship to be \_\_\_\_\_.

Finding by reason of extraordinary or exceptional conditions or circumstances, which are peculiar to the land, structure or building involved, the literal enforcement of the terms of the Code would result in unnecessary hardship; that such extraordinary or exceptional conditions or circumstances do not apply generally to other property in the same use district; and that the variance to be granted will not cause substantial detriment to the public good or impair the purposes, spirit, and intent of the Code, or the Comprehensive Plan"



# WHITE SURVEYING COMPANY

providing land surveying services since 1940

9936 E. 55th Place • Tulsa, OK 74146 • 918.663.6924 • 918.664.6366 fax

# LOT LINE ADJUSTMENT

INVOICE NO.: STK 22-108740 CLIENT: BILL DRIVER

Existing Un-Divided Tract:
A tract of land being the Southwest Quarter of the Northeast Quarter of the Southwest Quarter (SW/4 NE/4 SW/4) AND the South 35:00 leat of the West 35:00 feet of the Southwest Quarter of the Northeast Quarter of the Southwest Quarter (SE/4 NE/4 SW/4) AND the West 35:00 leat of the East held of the Southwest Quarter of the Southwest Quarter (SW/4 SW/4) AND the West Quarter (E/2 SE/4 SW/4) of Socilion 33, Township 21 North, Range 14 East, of the Indian Base and Meridan, Tabo County, State of Didahomo, occursing to the U.S. Government Survey thereof

Dislatomo, occasing to the U.S. Covariment Survey wherein a free to fond being a part of the Southwest Quarter of the Northeast Quarter of the Southwest Quarter (SW/A NE/A SW/A) of Section 33. Township 21 North, Range 14 East, of the Indian Base and Mendian, Tukso County, State of Okiohoma, occarding to the U.S. Government Survey thereof, sold tract being described as follows: Commercing of the Southwest corner of the SW/4 of the NE/4 of the SW/4; Thence North 01/08/51 West clong the West line of the SW/4 of the NE/4 of the SW/4 for 150.00 feet to the Point of Beginning; Thence continuing North 01/08/51 West along the West line of the SW/4 of the NE/4 of the SW/4 for 651.77 feet to the Northeast corner of the SW/4 of the NE/4 of the SW/4 for 651.77 feet to the Northeast corner of the SW/4 of the NE/4 of the SW/4 for 651.77 feet to the Northeast corner of the SW/4 of the NE/4 of the SW/4 for 651.77 feet to the Northeast corner of the SW/4 of the NE/4 of the NE/4 of the NE/4 of the SW/4 for 653.13 feet to a point, sold point being 1.00 feet North of the Southeast corner of the SW/4 of the NE/4 of the SW/4 for 658.13 feet to a point, sold point being 1.00 feet North of the Southeast corner of the SW/4 of the NE/4 of the SW/4 finesce North 62°56°49′West for 313.23 feet; Thence South B8'38'58′West for 386.00 feet to the Point of Beginning.

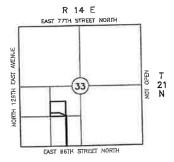
fact to the Point of Beginning.

Truct 2:

A tract of land being a part of the Southwest Quarter of the Northeast Quarter of the Southwest Quarter (SW/A NE/A SW/A) of Section 33, Tamship 21 North, Range 14 East, of the Indian Base and Meridian, Tulsa County, State of Oklahoma, according to the U.S. Government Tulsa County, State of Oklahoma, according to the U.S. Government Southwest corner of the SW/A of the NE/A of the SW/A; Thence North Southwest corner of the SW/A of the NE/A of the SW/A; Thence North SW/S 167 150.00 feet; Thence North SW/S 253-25 East for 355.00 feet; Thence South 62'56'49' East for 313.23 feet to a point on the East line of the SW/A of the NE/A of the SW/A; Thence South 01'10'19' East along the East line of the SW/A; Thence South 01'10'19' East along the East line of the SW/A; Thence South 01'10'19' Loo feet to the Southeast carner of the SW/A; thence South 01'10'19' Loo feet to the Southeast carner of the SW/A; thence South 01'10'19' Loo feet to the Southeast carner of the SW/A; thence South 01'10'19' Loo feet to the South SW/A; thence South 01'10'19' Loo feet to the South 01'10'19' Loo feet to the South 01'10'19' Loo feet to the SW/A; the SW/A; the South 01'10'19' Loo feet to the SW/A; the SW/A; the SW/A; the South 01'10'19' Loo feet to the SW/A; the

Survey thereof

Eosement Tract:
South 35.00 feet of the West 35.00 feet of the Southeast Quarter of the Northeast Quarter of the Southeast Quarter (St/4 NE/4 SW/4)
AND the West 35.00 feet of the East Holf of the Southeast Quarter of the AND A tract of land being a part of the Southeast Quarter of the AND A tract of land being a part of the Southeast Quarter of the Sout



SW CORNER SECTION JJ

LIGHN L LIGHT, JR. CERTIFY THAT THIS PROJECT WAS COMPLETED UNDER MY DIRECT AND RESPONSIBLE CHARGE FROM AN ACTUAL SURVEY MADE UNDER MY SUPERMISON AND THIS PLAT OF SURVEY MEETS THE GRACHAM ANSWARM STANDINGS FOR THE PROJECT OF LAND SURVEYMENT AS ADOPTED BY THE GRACHAMA STATE BOARD OF LICENSURE FOR PROFESSIONAL ENGINEERS AND LAND SURVEYORS.

CALL DUE FOR LOCATION OF LINCERCROLING UPLITES.

04/33-21-14\5W\108745\0+0\108745L372 REV050722.d+g 06/07/22

#### LEGEND

FENCE
UTILITY EASEMENT
DRAINAGE EASEMENT
METERING POINT
CHORD BEARING
BURBED ELECTRIC &
TELEPHONE CABLE
EASEMENT
(APPROXIMATE
LOCATION)

NE CORNER OF THE SW/4 NE/4 SW/4 661.77 N 88'38'20" E TRACT 1 357,504 SQ. FT. 8,21 ACRES 509.01 658.13 METAL BUILDINGS EASEMENT TRACT N 853638" E 6298" 5 88'38'58 150.00' \$ 88°38'58" W 35.00' 5 01.10,18, E N 62'56'49" H 71,46" N 01'10'19" W S 88'38'58" W 662.05 POINT OF COMMENCEMENT TRACT I NW CORNER OF THE SW/4 NE/4 SW/4 SE CORNER OF THE SW/4 NE/4 SW/4 AND FONT OF COMMENCENS EASEMENT TRACT TRACT 2 126,106 SQ. 2.90 ACRES LOT 1, BLOCK 1, MINGO COLINESS ASSEMBLY OF GOD CHURCH, PLAT NO. 4996 EASEMENT TOUCH 1318.26

SE CONNER OF THE SH/4 NE/4 SW/4 AND POINT OF SW/4 SEVE EASEMENT TRACT DETAIL SCALE: 1"=40" 12 THE SW/4 SECTION JJ 16.5' STATUTORY RIGHT-OF-WAY 627.62 N 88'40'14" E 1987.85 N 88'40'14" E S 88'40'14" W REVISIONS ND. DATE BY DESCRIPTION

1 6/10/22 MA ADDED EASEMENT TRACT

15

62.93

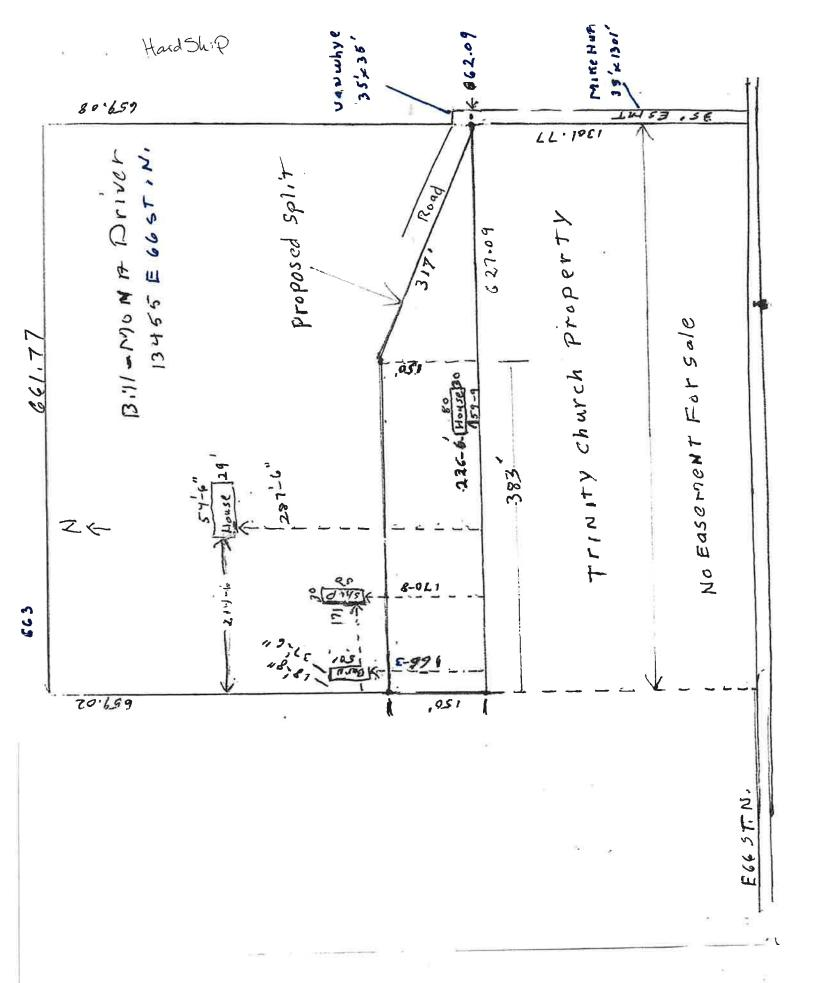
# **GENERAL NOTES**

OKLAHON

THE BEARINGS SHOWN HEREON ARE BASED ON: THE SOUTH LINE OF THE SW/4 OF SECTION 33 BEING N 88'40"14" E AS TIED TO THE OKLAHOMA STATE PLANE COORDINATE SYSTEM NAD 83 (2011).

WHITE SURVEYING COMPANY CERTIFICATE OF AUTHORIZATION NO. CA1056 JOHN L LIBBY JR. L.S.1806 elele

UPPRITERED PROFESSIONAL RVEYOR CHLAHOMA NO. 1666



We are hoping to acquire a lot split from Tulsa County with an easement variance on our property that our son and family currently lives. There is no easement property available for purchase.

The high cost of housing or land for a modular home seemed to be out of reach for them. If we can deed them a piece of our land at no cost to them makes it affordable for a modular permanent home and have our son near by to help us stay on the property as long as possible during our old age. We are in our seventies.

We also want to deed our other two children a fair and equal part of the property after we have passed.

Mona Driver



#### COMPANY SURVEYING WHITE

providing land surveying services since 1940

9936 E. 55th Place • Tulsa, OK 74146 • 918.663.6924 • 918.664.8366 fax

# LOT LINE ADJUSTMENT

INVOICE NO.: STK 22-108740 CLIENT: BILL DRIVER

Existing Un-Divided Tract:

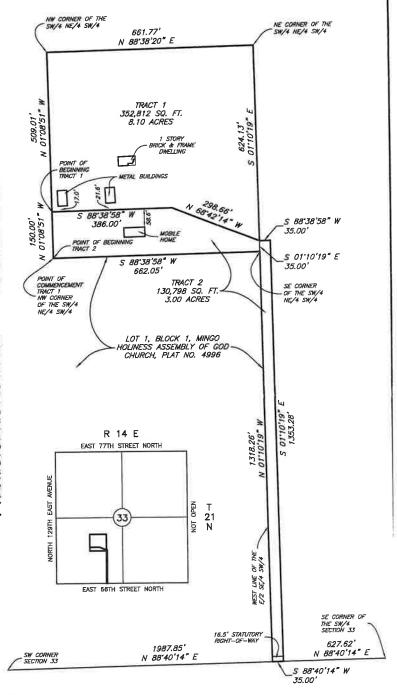
A tract of land being the Southwest Quarter of the Northeast Quarter of the Southwest Quarter (SW/4 NE/4 SW/4) AND the South 35.00 feet of the West 35.00 feet of the Southeast Quarter of the Northeast Quarter of the Southwest Quarter (SE/4 NE/4 SW/4) AND the West 35.00 feet of the East Holf of the Southeast Quarter of the Southwest Quarter (E/2 SE/4 SW/4) of Section 33, Township 21 North, Range 14 East, of the Indian Base and Meridian, Tulsa County, State of Oklahoma, according to the U.S. Government Survey thereof

Tract 1:

A tract of land being a part of the Southwest Quarter of the Northeast Quarter of the Southwest Quarter (SW/4 NE/4 SW/4) of Section 33, Township 21 North, Range 14 East, of the Indian Base and Meridian, Tulsa County, State of Oklohoma, according to the U.S. Government Survey thereof, sold tract being described as follows: Commencing at the Southwest corner of the SW/4 of the NE/4 of the SW/4; Thence North 01'08'51' West along the West line of the SW/4 of the NE/4 of the SW/4 for 150.00 feet to the Point of Beginning; Thence continuing North 01'08'51' West along the West line of the SW/4 of the NE/4 of the SW/4; Thence North 88'38'20' East along the North line of the SW/4; Thence North 88'38'20' East along the North line of the SW/4 of the NE/4 of the SW/4 of the NE/4 of the SW/4 of the NE/4 of the SW/4; Thence South 01'10'19' East along the East line of the SW/4; Thence South 01'10'19' East along the East line of the SW/4 of the NE/4 of the SW/4 for 62'4.13 feet to a point, soid point being 35.00 feet North of the Southeast corner of the SW/4 of the NE/4 of the SW/4; Thence North 68'42'14' West for 298.86 feet; Thence South 88'38'58' West for 386.00 feet to the Point of Beginning.

Tract 2:

A tract of land being a part of the Southwest Quarter of the Northeast Quarter of the Southwest Quarter (SW/4 NE/4 SW/4) of Section 33, Township 21 North, Range 14 East, of the Indian Base and Meridian, Tulsa County, State of Oklahoma, according to the U.S. Government Survey thereof, said tract being described as follows: Beginning at the Southwest corner of the SW/4 of the NE/4 of the SW/4; Thence North 01'08'51' West along the West line of the SW/4; Thence North 01'08'51' West along the West line of the SW/4 of the NE/4 of the SW/4 for 150.00 feet; Thence North 88'38'58' East for 386.00 feet; Thence South 88'42'14' East for 298.66 feet to a point on the East line of the SW/4 of the NE/4 of the SW/4; Thence South 01'10'19' East along the East line of the SW/4; Thence South 01'10'19' East along the East line of the SW/4 of the NE/4 of the SW/4; Thence South 88'38'58' West along the South line of the SW/4; Thence South 88'38'58' West along the South line of the SW/4 of the NE/4 of the Sw/4 of the Sw/4



GENERAL NOTES

THE BEARINGS SHOWN HEREON ARE BASED ON: THE OKLAHOMA STATE PLANE COORDINATE SYSTEM NAD 83 (2011).

#### SURVEYOR'S STATEMENT

I, RANDY K. SHOEFSTALL, CERTIFY THAT THIS PROJECT WAS COMPLETED UNDER MY DIRECT AND RESPONSIBLE CHARGE FROM AN ACTUAL SURVEY MADE UNDER MY SUPERVISION AND THIS PLAT OF SURVEY MEETS THE OKLAHOMA MINIMUM STANDARDS FOR THE PRACTICE OF LAND SURVEYING AS ADOPTED BY THE OKLAHOMA STATE BOARD OF LICENSURE FOR PROFESSIONAL ENGINEERS AND LAND SURVEYORS.





WHITE SURVEYING COMPANY CERTIFICATE OF AUTHORIZATION NO. CA1098

LEGEND

FENCE UTILITY EASEMENT DRAINAGE EASEMENT

METERING POINT CHORD BEARING CHORD BEARING
BURIED ELECTRIC &
TELEPHONE CABLE
EASEMENT
(APPROXIMATE
LOCATION)

DATE: 5/10/2022 CBOA-297 GRY DRO KLAHOMA NO. 1676



Case Number: CBOA-2980

Hearing Date: 07/19/2022 1:30 PM

Case Report Prepared by:

**Jay Hoyt** 

**Owner and Applicant Information:** 

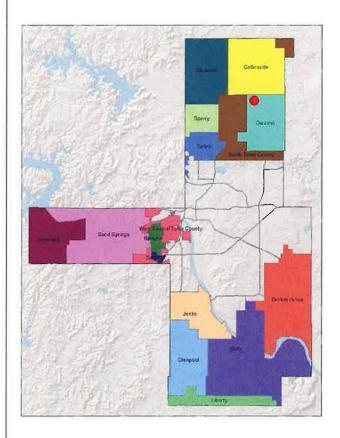
**Applicant: Thomas Aleshire** 

**Property Owner: ALESHIRE, THOMAS D** 

& REBECCA S TTEES

<u>Action Requested</u>: Use Variance to permit Use Unit 15, Other Trades and Services, to allow a Service Establishment business in an AG district (Section 1215); and a Variance from the all-weather parking surface requirement (Section 1340.D).

## **Location Map:**



Tulsa County Comprehensive Land Use Plan

### **Additional Information:**

**Present Use: Residential with Personal** 

Office

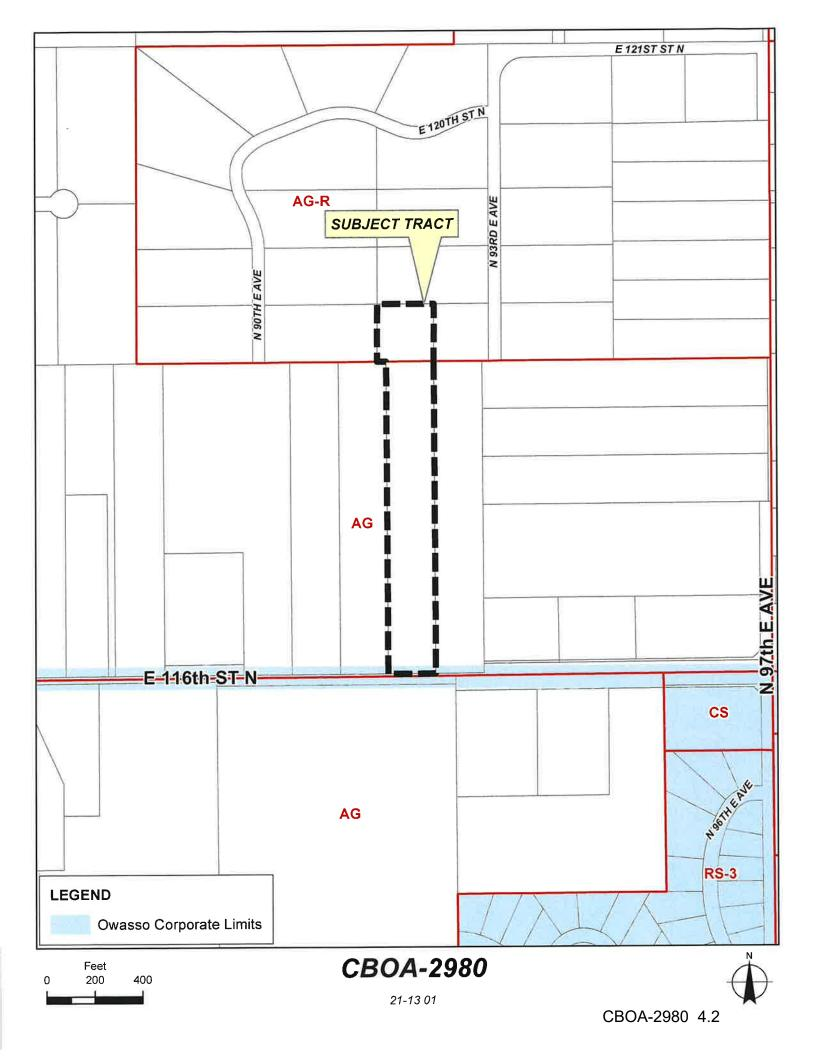
Tract Size: 7.28 acres

**Location: 9209 E 116 ST N** 

**Present Zoning: AG-R, AG** 

Fenceline/Area: Owasso

**Land Use Designation: Residential** 



# TULSA COUNTY BOARD OF ADJUSTMENT CASE REPORT

TRS: 1301 CASE NUMBER: CBOA-2980

CZM: 11 CASE REPORT PREPARED BY: Jay Hoyt

**HEARING DATE:** 07/19/2022 1:30 PM

**APPLICANT:** Thomas Aleshire

**ACTION REQUESTED:** Use Variance to permit Use Unit 15, Other Trades and Services, to allow a Service Establishment business in an AG district (Section 1215); and a Variance from the all-weather parking surface requirement (Section 1340.D).

**LOCATION:** 9209 E 116 ST N **ZONED:** AG-R, AG

FENCELINE: Owasso

PRESENT USE: Residential with Personal Office TRACT SIZE: 7.28 acres

**LEGAL DESCRIPTION: BEG 1032.76E SWC SE TH N1324.46 W31.31 N240 E232.40 S1564.36 W200** 

POB LESS S16.5 THEREOF FOR RD SEC 1 21 13 7.283ACS, Tulsa County, State of Oklahoma

**RELEVANT PREVIOUS ACTIONS: None Relevant** 

**ANALYSIS OF SURROUNDING AREA:** The subject tract is surrounded by AG and AG-R zoning and residential uses.

#### **STAFF COMMENTS:**

The applicant is before the Board to request a Use Variance to permit Use Unit 15, Other Trades and Services, to allow a Service Establishment business in an AG district (Section 1215); and a Variance from the all-weather parking surface requirement (Section 1340.D).

The applicant has provided the statement "I, Thomas Aleshire, live on the property described in the Tulsa County Board of Adjustment Application. I also own and operate Allied Industrial Coatings. Allied Industrial Coatings is a service-based business with all business activities conducted off site with the exception of storage of equipment and supplies, and my personal office in which I have no other office employees. I currently have 3-4 application technicians which park their personal vehicles at the shop area shown on the site plan, load the necessary equipment and supplies for the job requirements and leave for the job site. There are times when these job sites are located out of state and the shop may not be accessed for several days or weeks.

I have owned the said property since July 18, 2005 and have conducted the same said business out of the property since that time. I am requesting that the Board of Adjustment grant the use variance to permit Use Unit 15, Other Trades and Services."

#### Sample Motion:

<b>Finding</b>	the	hardship	to be	
----------------	-----	----------	-------	--

Finding by reason of extraordinary or exceptional conditions or circumstances, which are peculiar to the land, structure or building involved, the literal enforcement of the terms of the Code would result in unnecessary hardship; that such extraordinary or exceptional conditions or circumstances do not apply generally to other property in the same use district; and that the variance to be granted will not cause substantial detriment to the public good or impair the purposes, spirit, and intent of the Code, or the Comprehensive Plan."





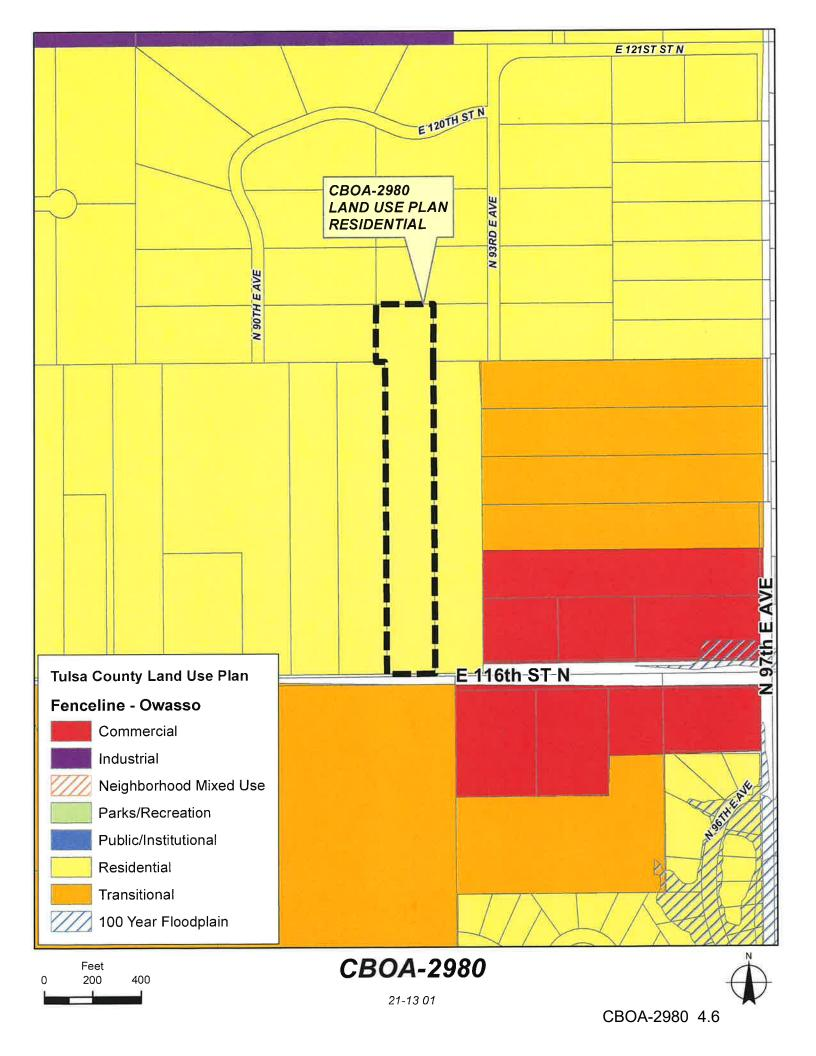


CBOA-2980

21-13 01

Note: Graphic overlays may not precisely align with physical features on the ground.





#### HARDSHIP:

I, Thomas Aleshire, live on the property described in the Tulsa County Board of Adjustment Application. I also own and operate Allied Industrial Coatings. Allied Industrial Coatings is a service-based business with all business activities conducted off site with the exception of storage of equipment and supplies, and my personal office in which I have no other office employees. I currently have 3-4 application technicians which park their personal vehicles at the shop area shown on the site plan, load the necessary equipment and supplies for the job requirements and leave for the job site. There are times when these job sites are located out of state and the shop may not be accessed for several days or weeks.

I have owned the said property since July 18, 2005 and have conducted the same said business out of the property since that time. I am requesting that the Board of Adjustment grant the use variance to permit Use Unit 15, Other Trades and Services.

Themer Olehi

#### **LEGAL DESCRIPTION:**

A tract of land in the South Half of the Southeast Quarter (S/2 SE/4) of Section One (1), Township Twenty-one (21) North, Range Thirteen (13) East of the Indian Base and Meridian, Tulsa County, State of Oklahoma, according to the U.S. Government Survey thereof, more particularly described as follows, towit:

COMMENCING at the Southwest Corner of the SE/4 of Section One (1); thence North 89°59'30" East along the South line of the SE/4 a distance of 1032.76 feet to the Point of Beginning; thence North 00°23'55" East a distance of 1321.72 feet; thence North 89°54'16" East a distance of 200 feet; thence South 00°23'55" East a distance of 1322.02 feet to a point on the South line of said SE/4; Thence South 89°59'30" West along said South line a distance of 200 feet to the POINT OF BEGINNING. Said property subject to any easements and /or right-of-ways that may be of record.

#### AND

The South 240 feet of the West 470 feet of the East 1650.03 feet of the North Half of the Southeast Quarter (N/2 SE/4) of Section One (1), Township Twenty -one (21) North, Range Thirteen (13) East of the Indian Base and Meridian, Tulsa County, State of Oklahoma, according to the U.S. Government Survey thereof.

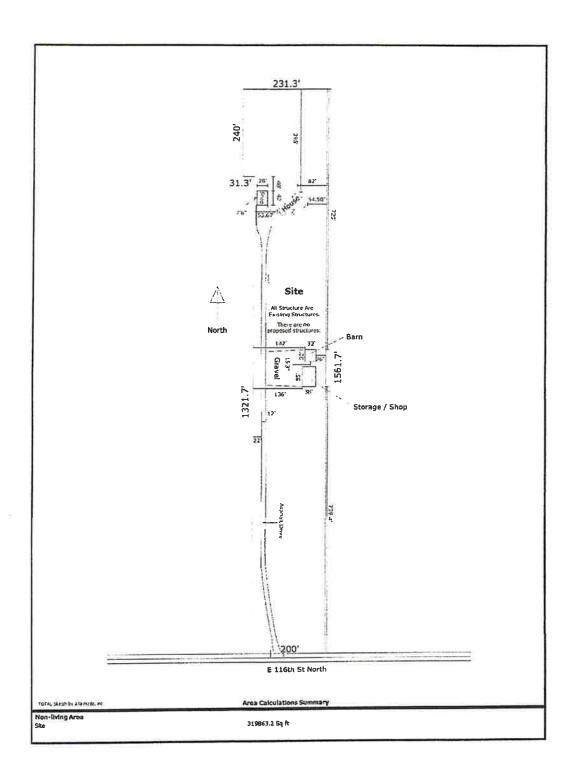
#### Less and Except

A tract of land in the North Half of the Southeast Quarter (N/2 SE/4) of Section One (1), Township Twenty-One North, Range Thirteen (13) East of the Indian Base and Meridian, Tulsa County, State of Oklahoma, according to the U.S. Government Survey thereof, more particularly described as follows, towit:

Commencing as the Southeast Corner of the Northeast Quarter (NE/4) of said Section One (1); thence South 88°27′36″ West a distance of 1180.03 feet; thence South 01°32′05″ East a distance of 1084.24 feet to the POINT OF BEGINNING; thence continuing South 01°32′05″ East a distance of 240 feet to a point on the South line of the North Half of said Southeast Quarter (SE/4); thence South 88°26′13″ West along the South line of the North Half of said Southeast Quarter (SE/4) a distance of 238.68 feet; thence North 01°16′35″ West a distance of 239.98 feet; thence North 88°26′12″ East a distance of 237.60 feet point of beginning. Said tract containing 57,151.24 square feet or 1.3 Acres more or less.

### **Building Sketch**

Owner	Tom & Becky Aleshire Re	vocable Trust, dated December 15, 2014					
Property Address	9209 E 116th St N						
City	Owasso	County Tulsa	State	OK	Zip Code	74055	
Lendor/Client	N/A						



Form SKT.BLDSKI - "TOTAL" appraisal software by a la mode, inc. - 1-800-ALAMODE



Case Number: CBOA-2981

Hearing Date: 07/19/2022 1:30 PM

Case Report Prepared by:

**Jay Hoyt** 

**Owner and Applicant Information:** 

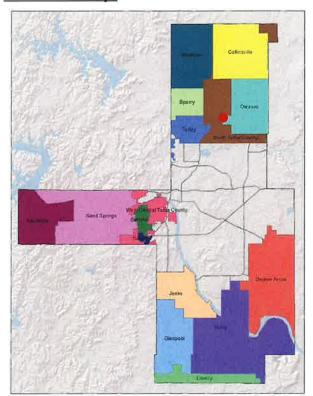
**Applicant:** Jamie Bowling

**Property Owner: BOWLING, JAMES W JR** 

AND LACI

<u>Action Requested</u>: Variance to allow a detached accessory building to be located in the side yard in an RE district. (Section 420.2.A-2)

## **Location Map:**



# **Additional Information:**

**Present Use: Residential** 

Tract Size: 0.52 acres

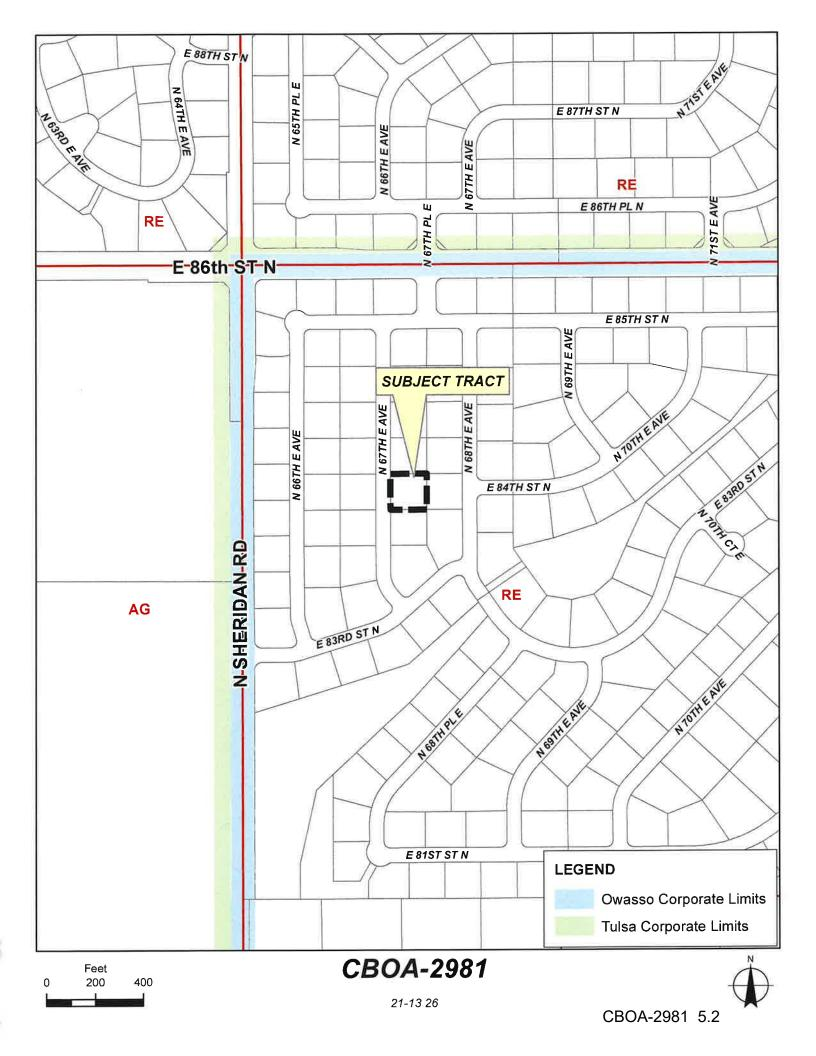
Location: 8387 N 67 AV E

**Present Zoning: RE** 

Fenceline/Area: Owasso

**Land Use Designation: Residential** 

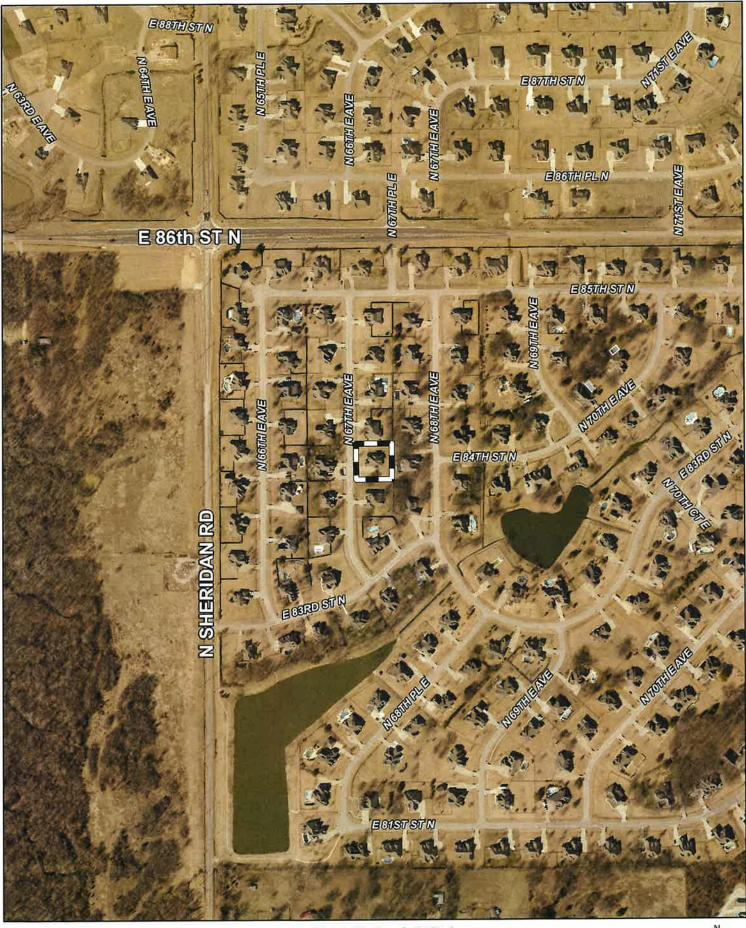
Tulsa County Comprehensive Land Use Plan

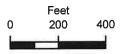


# TULSA COUNTY BOARD OF ADJUSTMENT CASE REPORT

TRS: 1326 CASE NUMBER: CBOA-2981 **CZM: 17 CASE REPORT PREPARED BY:** Jay Hoyt **HEARING DATE:** 07/19/2022 1:30 PM **APPLICANT:** Jamie Bowling ACTION REQUESTED: Variance to allow a detached accessory building to be located in the side yard in an RE district. (Section 420.2.A-2) ZONED: RE **LOCATION:** 8387 N 67 AV E **FENCELINE:** Owasso PRESENT USE: Residential TRACT SIZE: 0.52 acres LEGAL DESCRIPTION: LT 3 BLK 7, CROSSING AT 86TH STREET PHASE I Tulsa County, State of Oklahoma **RELEVANT PREVIOUS ACTIONS:** None Relevant **ANALYSIS OF SURROUNDING AREA:** The subject tract is surrounded by RE zoning and residential uses. **STAFF COMMENTS:** The applicant is before the Board to request a Variance to allow a detached accessory building to be located in the side yard in an RE district. (Section 420.2.A-2) According to the site plan provided by the applicant, they propose to construct a 24'-10" X 24'-10" garage adjacent to the existing home. The applicant provided the statement "Size of rear yard makes it difficult to fit garage without encroaching into side yard. Additionally drainage of current yard would be affected creating additional problems. If inclined to approve, the Board may consider any condition it deems necessary and reasonably related to the request to ensure that the proposed accessory building is compatible with and non-injurious to the surrounding area. Sample Motion: "Move to \_\_\_\_\_ (approve/deny) a Variance to allow a detached accessory building to be located in the side yard in an RE district. (Section 420.2.A-2) Per the Conceptual Plan(s) shown on page(s) \_\_\_\_\_\_ of the agenda packet. Subject to the following conditions, if any: \_\_\_\_\_\_\_ Finding the hardship to be \_\_\_\_\_.

Finding by reason of extraordinary or exceptional conditions or circumstances which are peculiar to the land, structure or building involved, the literal enforcement of the terms of the Code would result in unnecessary hardship; that such extraordinary or exceptional conditions or circumstances do not apply generally to other property in the same use district; and that the variance to be granted will not cause substantial detriment to the public good or impair the purposes, spirit, and intent of the Code, or the Comprehensive Plan.







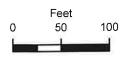
CBOA-2981

21-13 26

Note: Graphic overlays may not precisely align with physical features on the ground.







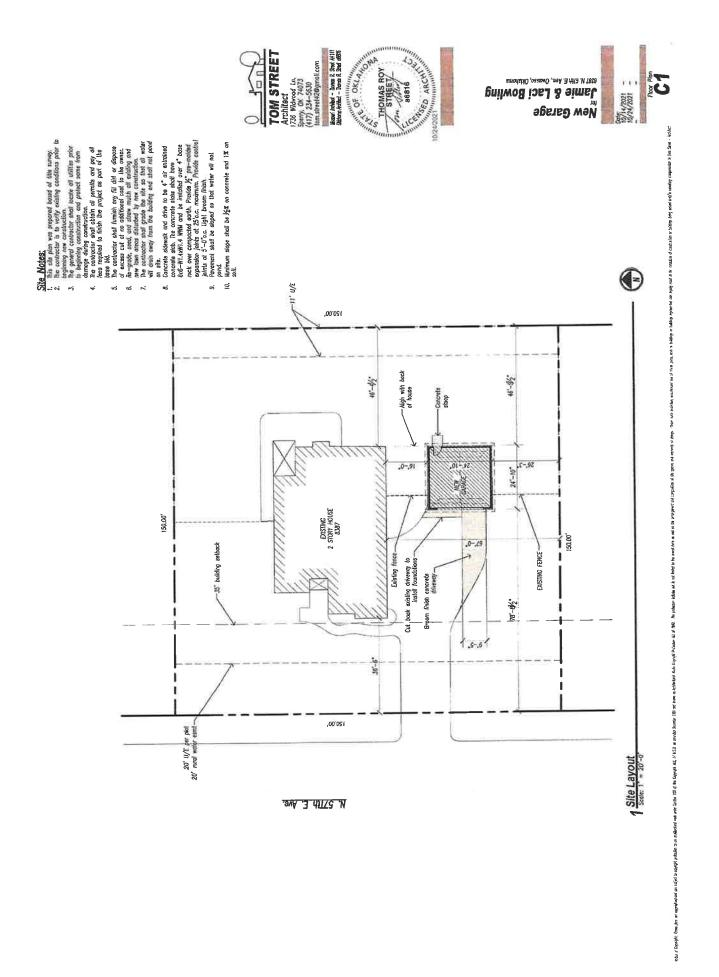


CBOA-2981

21-13 26

Note: Graphic overlays may not precisely align with physical features on the ground.







Case Number: CBOA-2982

Hearing Date: 07/19/2022 1:30 PM

## Case Report Prepared by:

Jay Hoyt

## **Owner and Applicant Information:**

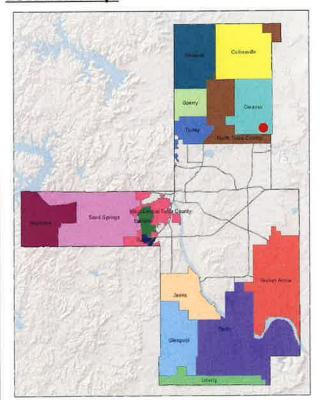
**Applicant:** Lisa Moser

**Property Owner: MOSER, CHAD AARON** 

& LISA D

Action Requested: Use Variance to permit a parrot rescue and rehabilitation center (Use Unit 15) in an RE district (Section 1215); Variance to permit a detached accessory building to exceed 750 square feet in the RE district (Section 240); Variance to allow a detached accessory building to be located in the side yard in an RE district. (Section 420.2.A-2)

## **Location Map:**



Tulsa County Comprehensive Land Use Plan

### **Additional Information:**

**Present Use: Residential** 

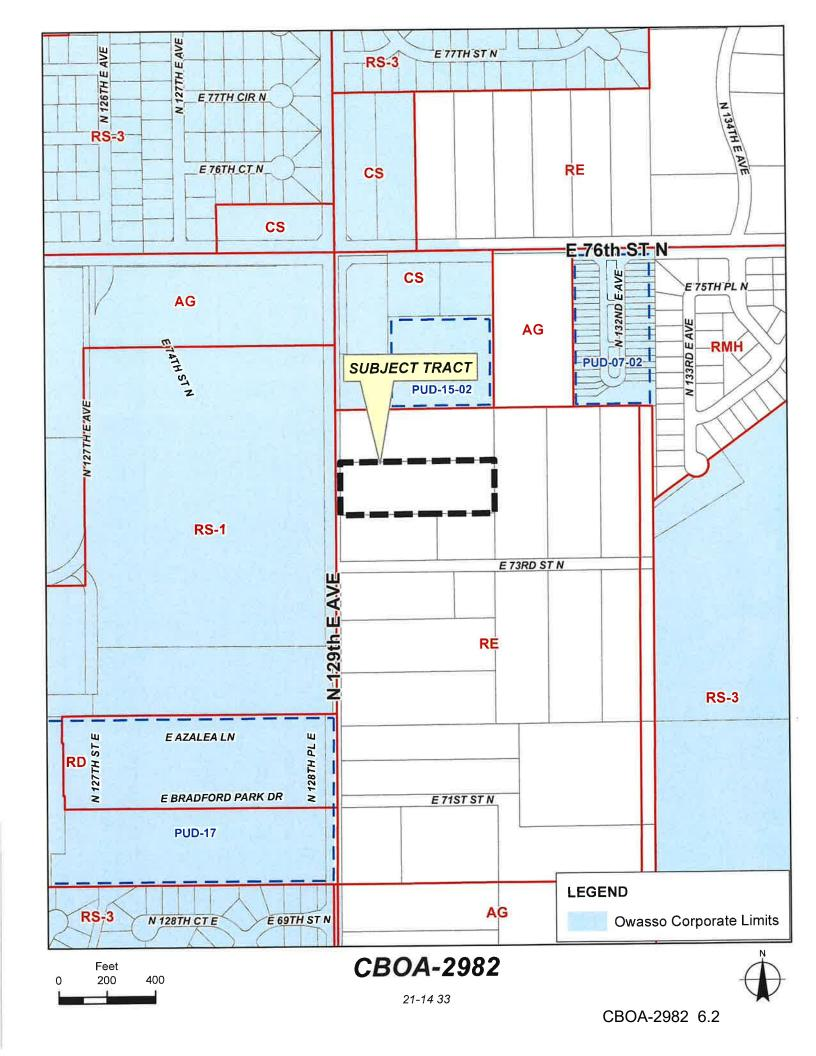
Tract Size: 3.25 acres

Location: 7403 N 129 AV E

**Present Zoning: RE** 

Fenceline/Area: Owasso

Land Use Designation: Residential



## TULSA COUNTY BOARD OF ADJUSTMENT CASE REPORT

TRS: 1433 CASE NUMBER: CB0A-2982

CZM: 18 CASE REPORT PREPARED BY: Jay Hoyt

**HEARING DATE:** 07/19/2022 1:30 PM

**APPLICANT:** Lisa Moser

**ACTION REQUESTED:** Use Variance to permit a parrot rescue and rehabilitation center (Use Unit 15) in an RE district (Section 1215); Variance to permit a detached accessory building to exceed 750 square feet in the RE district (Section 240); Variance to allow a detached accessory building to be located in the side vard in an RE district. (Section 420.2.A-2)

LOCATION: 7403 N 129 AV E ZONED: RE

**FENCELINE:** Owasso

PRESENT USE: Residential TRACT SIZE: 3.25 acres

LEGAL DESCRIPTION: S220 N440 SW NW NW LESS W16.5 THEREOF FOR RD SEC 33 21 14 3.25ACS,

Tulsa County, State of Oklahoma

**RELEVANT PREVIOUS ACTIONS:** None Relevant

**ANALYSIS OF SURROUNDING AREA:** The subject tract is surrounded to the north, east and south by RE zoning, with RS-1 (Owasso) zoning to the west. The site currently contains a single-family residence.

#### **STAFF COMMENTS:**

The applicant is before the Board to request a Use Variance to permit a parrot rescue and rehabilitation center (Use Unit 15) in an RE district (Section 1215); Variance to permit a detached accessory building to exceed 750 square feet in the RE district (Section 240); Variance to allow a detached accessory building to be located in the side yard in an RE district. (Section 420.2.A-2).

<u>Please Note:</u> The Variance request for a detached accessory building to exceed 750 square feet in the RE district is not needed, since there is not a size limitation on accessory buildings in the RE district.

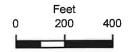
The applicant provided the following statement: "We feel that the lot is of sufficient size to easily accommodate the proposed additional building The proposed location will be 220 teet from the neighboring house to the north and 270 feet from the house to the southeast. Soft Landings Parrot Rescue is the only parrot rescue/sanctuary in the North Eastern part of Oklahoma. We provide a valuable service not only to the public, but to government agencies when they request our assistance with surrendered, seized, or found parrots. With Covid, the demand for surrendered and found outside birds has increased drastically as people are unable to financially care for their companion parrots. Therefore, we have had no choice but to expand our rescue space to appropriately accommodate the need of the parrots. The impact to the area will be very minimal as some of our neighbors are not residential and in fact businesses, such as the storage unit facility to the North of our property."

If inclined to approve, the Board may consider any condition it deems necessary and reasonably related to the request to ensure that the proposed accessory building is compatible with and non-injurious to the surrounding area.

Sample Motion:	
Unit 15) in an RE dist	approve/deny) Use Variance to permit a parrot rescue and rehabilitation center (Use rict (Section 1215); Variance to allow a detached accessory building to be located in district. (Section 420.2.A-2)
Finding the hardship	:o be
Finding by recent of a	pytra audinau, ar aventianal conditions ar circumstances, which are popular to the

Finding by reason of extraordinary or exceptional conditions or circumstances, which are peculiar to the land, structure or building involved, the literal enforcement of the terms of the Code would result in unnecessary hardship; that such extraordinary or exceptional conditions or circumstances do not apply generally to other property in the same use district; and that the variance to be granted will not cause substantial detriment to the public good or impair the purposes, spirit, and intent of the Code, or the Comprehensive Plan."





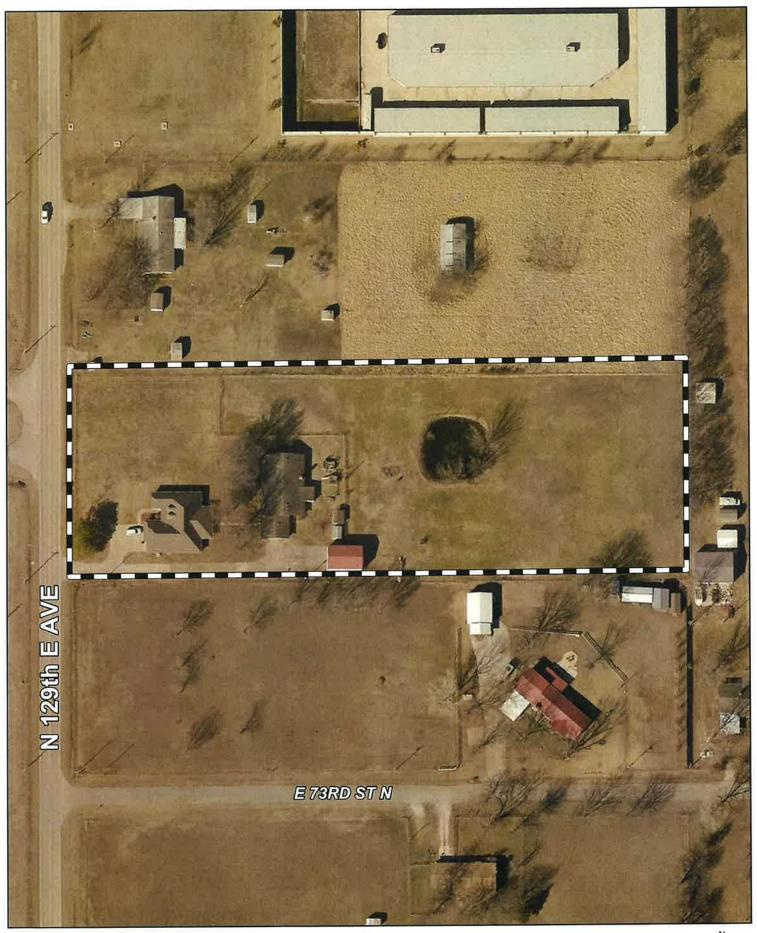


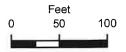
21-14 33

Note: Graphic overlays may not precisely align with physical features on the ground.









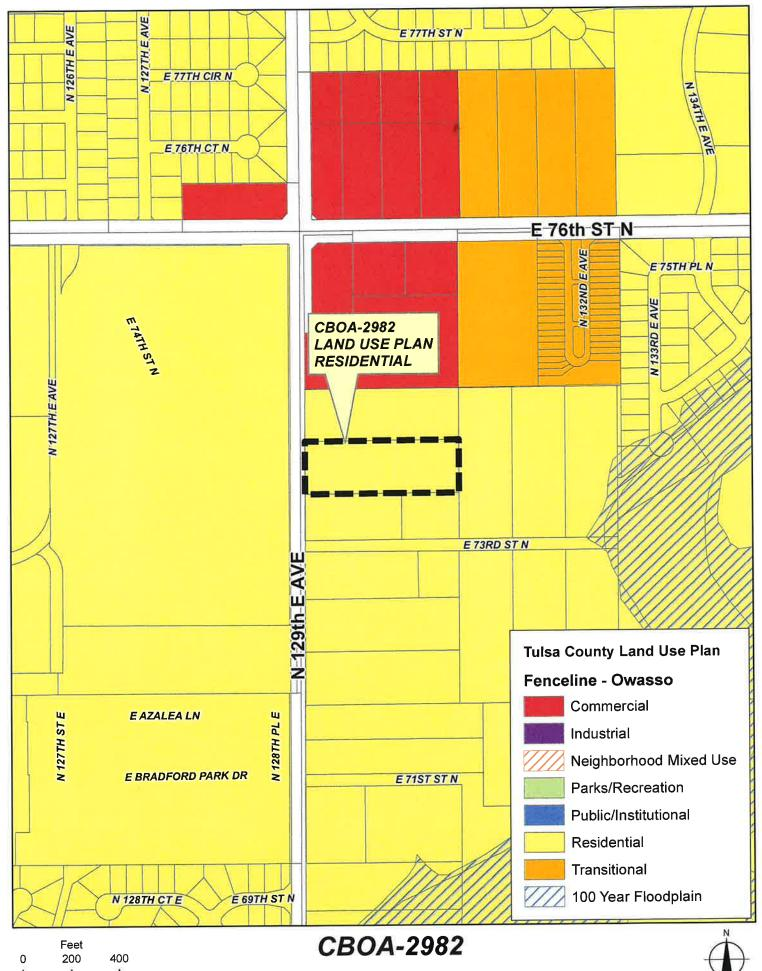


21-14 33

Note: Graphic overlays may not precisely align with physical features on the ground.

Aerial Photo Date: 2020/2021

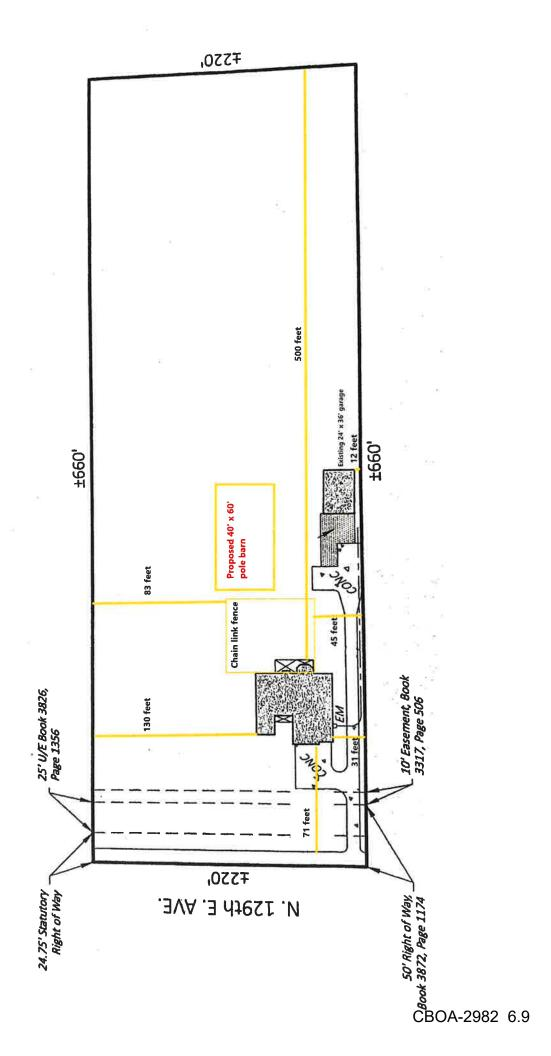




21-14 33

We feel that the lot is of sufficient size to easily accommodate the proposed additional building. The proposed location will be 220 feet from the neighboring house to the north and 270 feet from the house to the southeast.

Soft Landings Parrot Rescue is the only parrot rescue/sanctuary in the North Eastern part of Oklahoma. We provide a valuable service not only to the public, but to government agencies when they request our assistance with surrendered, seized, or found parrots. With Covid, the demand for surrendered and found outside birds has increased drastically as people are unable to financially care for their companion parrots. Therefore, we have had no choice but to expand our rescue space to appropriately accommodate the need of the parrots. The impact to the area will be very minimal as some of our neighbors are not residential and in fact businesses, such as the storage unit facility to the North of our property.





Case Number: CBOA-2983

Hearing Date: 07/19/2022 1:30 PM

## Case Report Prepared by:

Jay Hoyt

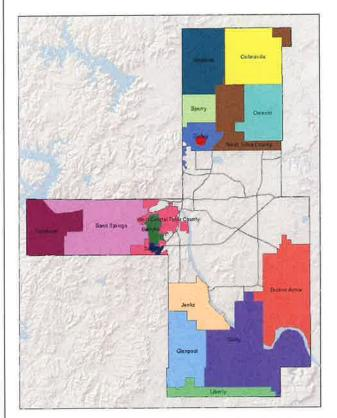
## **Owner and Applicant Information:**

**Applicant: Esmeralda Duarte** 

**Property Owner: MADRIGAL, JOSE A** 

<u>Action Requested</u>: Special Exception to permit a single-wide mobile home in an RS district (Section 410).

## **Location Map:**



Tulsa County Comprehensive Land Use Plan

## **Additional Information:**

Present Use: Vacant

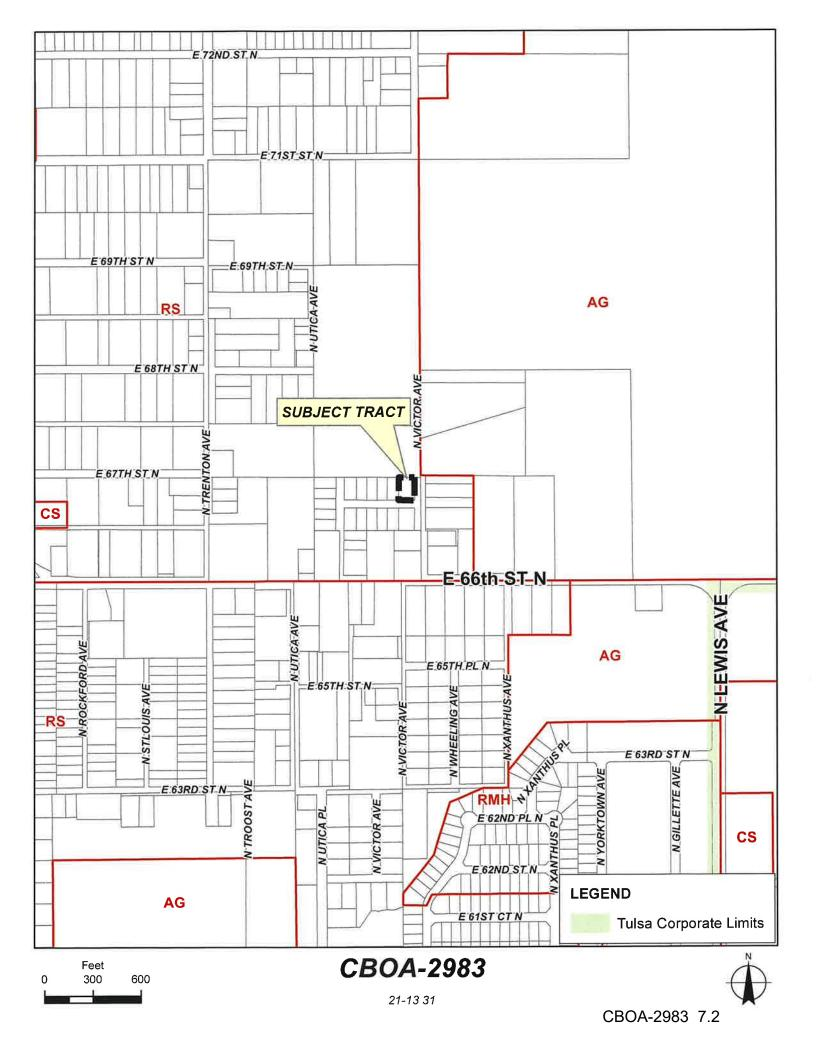
Tract Size: 0.32 acres

Location: 6706 N Victor Ave

**Present Zoning: RS** 

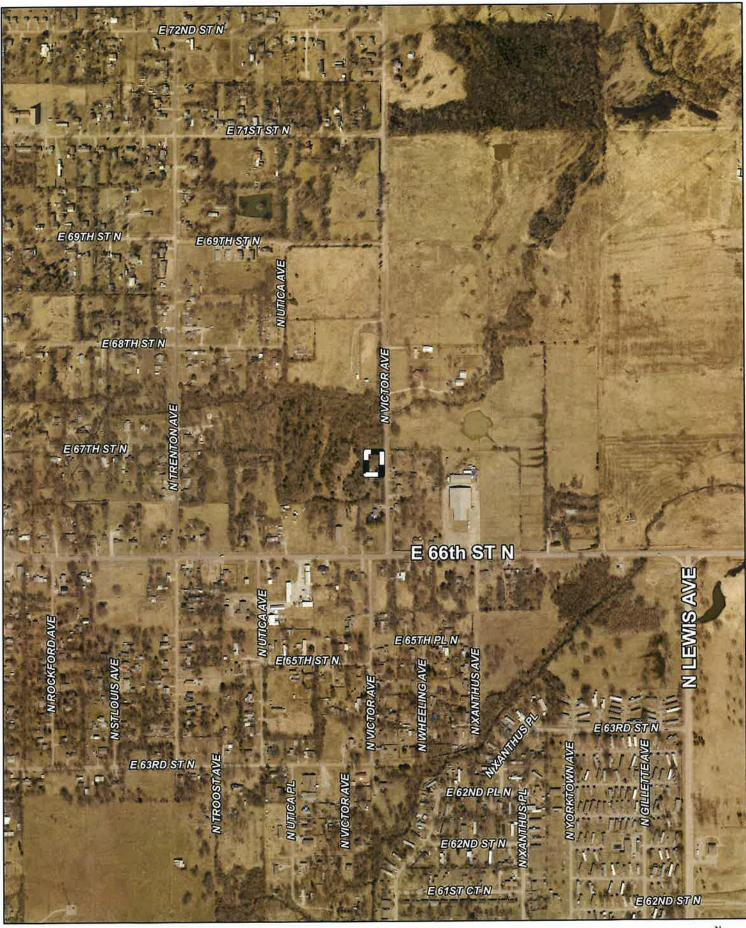
Fenceline/Area: Turley

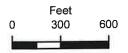
Land Use Designation: Rural Residential/Agriculture



# TULSA COUNTY BOARD OF ADJUSTMENT CASE REPORT

TRS: 1331	CASE NUMBER: CBOA-2983		
<b>CZM:</b> 16	CASE REPORT PREPARED BY: Jay Hoyt		
<b>HEARING DATE:</b> 07/19/2022 1:30 PM			
APPLICANT: Esmeralda Duarte			
<b>ACTION REQUESTED:</b> Special Exception to permit a single 410).	e-wide mobile home in an RS district (Section		
<b>LOCATION</b> : 6706 N Victor Ave	<b>ZONED</b> : RS		
FENCELINE: Turley			
PRESENT USE: Vacant	TRACT SIZE: 0.32 acres		
<b>LEGAL DESCRIPTION:</b> LT 6 BLK 3, TIBBS ADDN Tulsa County, State of Oklahoma			
RELEVANT PREVIOUS ACTIONS: None Relevant			
<b>ANALYSIS OF SURROUNDING AREA:</b> The subject tract is zoned RS with RS zoned lots to the north, south east and west. The sites to the north, south and west are vacant with the lots to the east containing single-family residences.			
STAFF COMMENTS:			
The applicant is before the Board to request a Special Exception to permit a single-wide mobile home in an RS district (Section 410).			
The subject lot is currently vacant. The applicant proposes to allow a single-wide mobile home on the lot, as illustrated on the site plan provided by the applicant.			
If inclined to approve, the Board may consider any condition it deems necessary and reasonably related to the request to ensure that the proposed accessory building is compatible with and non-injurious to the surrounding area.			
Sample Motion:			
"Move to (approve/deny) a Special Exception to district (Section 410).	o permit a single-wide mobile home in an RS		
Approved per conceptual plan on page of the agend	da packet.		
Subject to the following conditions (including time limitation, if any):			
Finding the Special Exception will be in harmony with the injurious to the neighborhood or otherwise detrimental to the	spirit and intent of the Code, and will not be e public welfare.		







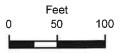
21-13 31

Note: Graphic overlays may not precisely align with physical features on the ground.

Aerial Photo Date: 2020/2021









21-13 31

Note: Graphic overlays may not precisely align with physical features on the ground.

Aerial Photo Date: 2020/2021



100.29 > 68 FE LONG 田 70 Parking 70 <-> Car. number, <-> CBOA-2983 7.6



Case Number: CBOA-2984

Hearing Date: 07/19/2022 1:30 PM

## Case Report Prepared by:

Jay Hoyt

## Owner and Applicant Information:

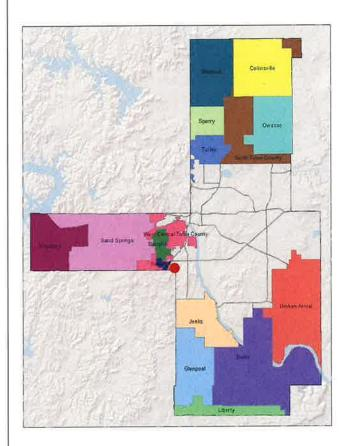
**Applicant:** Brian Brady

**Property Owner: BRADY, PATRICK** 

**BRIAN** 

<u>Action Requested</u>: Variance of to permit a detached accessory building in an RS district to be greater than 750 sf of floor area (Section 240.2.E)

### **Location Map:**



## Tulsa County Comprehensive Land Use Plan

## **Additional Information:**

Present Use: Residential

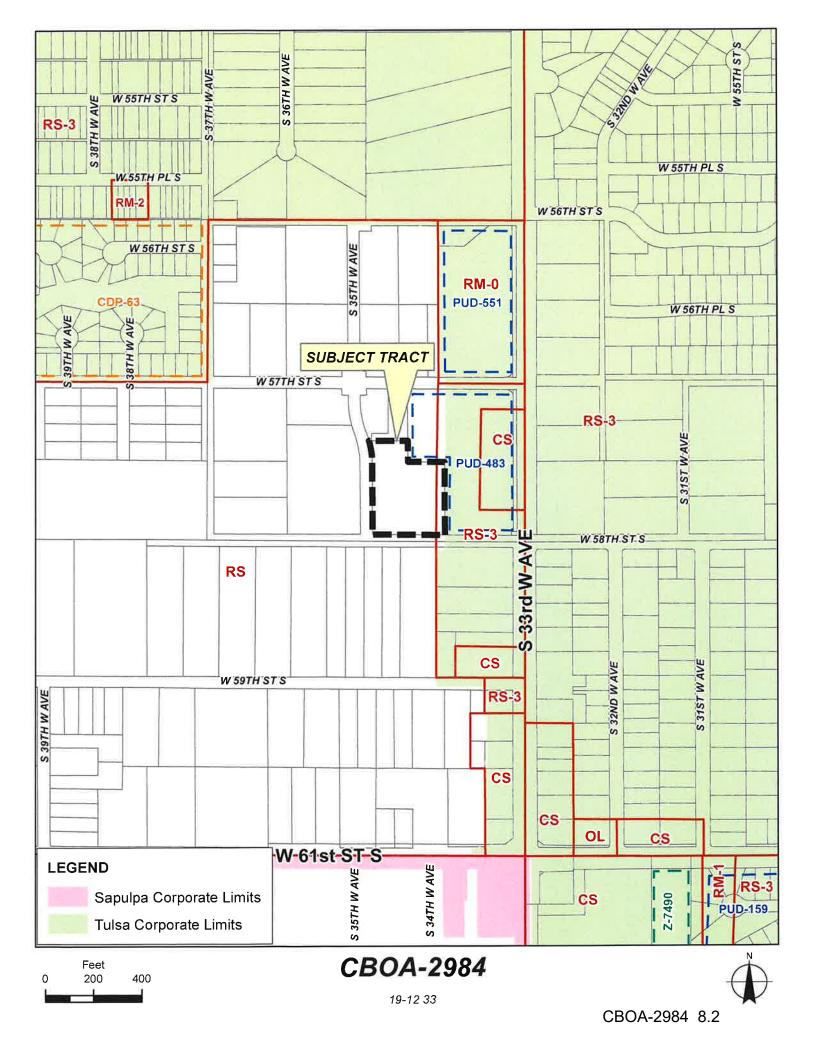
Tract Size: 2.49 acres

Location: 5723 S 35 AV W

**Present Zoning: RS,RS-3** 

Fenceline/Area: N/A

**Land Use Designation:** Rural Residential/Agricultural



## TULSA COUNTY BOARD OF ADJUSTMENT CASE REPORT

TRS: 9233 CASE NUMBER: CB0A-2984

CZM: 45 CASE REPORT PREPARED BY: Jay Hoyt

**HEARING DATE:** 07/19/2022 1:30 PM

**APPLICANT:** Brian Brady

ACTION REQUESTED: Variance of to permit a detached accessory building in an RS district to be greater

than 750 sf of floor area (Section 240.2.E)

**LOCATION:** 5723 S 35 AV W **ZONED:** RS,RS-3

FENCELINE: N/A

PRESENT USE: Residential TRACT SIZE: 2.49 acres

**LEGAL DESCRIPTION:** \$90 W/2 LT 11 & ALL LT 14, CAMPBELL HILLS

#### **RELEVANT PREVIOUS ACTIONS:**

**Subject Property:** 

<u>CBOA-2270 June 2007</u>: The Board denied a Use Variance to permit an existing trucking establishment in an RS district (Section 410) and a Variance of the paving requirement to permit the existing gravel parking and loading surfaces (Section 1340 and 1350).

Surrounding Property: None Relevant

**ANALYSIS OF SURROUNDING AREA:** The subject tract has been used as a trucking facility and is surrounded by RS to the north, south and west, which contain single-family residences and RS-3/PUD-483 to the east (City of Tulsa) containing a self-storage facility.

#### **STAFF COMMENTS:**

The applicant is before the Board to request a Variance of to permit a detached accessory building in an RS district to be greater than 750 sf of floor area (Section 240.2.E).

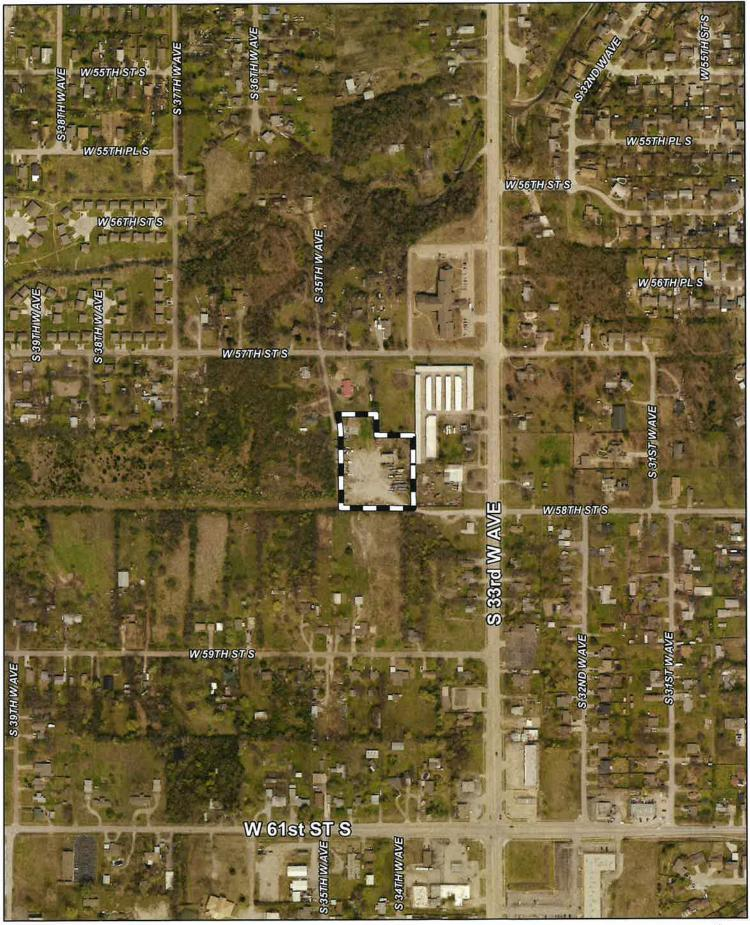
The applicant has stated that the proposed accessory building would be used for storage of personal equipment and vehicles and will not be used for commercial purposes. For commercial uses, the site would need to be rezoned to an appropriate commercial zoning district.


The applicant provided the statement: "Allowed detached accessory building square footage needs to be bigger to allow for a 40'X60' (2,400 sf) pole barn.

If inclined to approve, the Board may consider any condition it deems necessary and reasonably related to the request to ensure that the proposed accessory building is compatible with and non-injurious to the surrounding area.

"Move to (approve/deny) a Variance of to permit a detached accessory building in an RS district to be greater than 750 sf of floor area (Section 240.2.E)
Per the Conceptual Plan(s) shown on page(s) of the agenda packet.
Subject to the following conditions, if any:
Finding the hardship to be

Finding by reason of extraordinary or exceptional conditions or circumstances which are peculiar to the land, structure or building involved, the literal enforcement of the terms of the Code would result in unnecessary hardship; that such extraordinary or exceptional conditions or circumstances do not apply generally to other property in the same use district; and that the variance to be granted will not cause substantial detriment to the public good or impair the purposes, spirit, and intent of the Code, or the Comprehensive Plan.





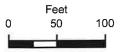


19-12 33

Note: Graphic overlays may not precisely align with physical features on the ground.





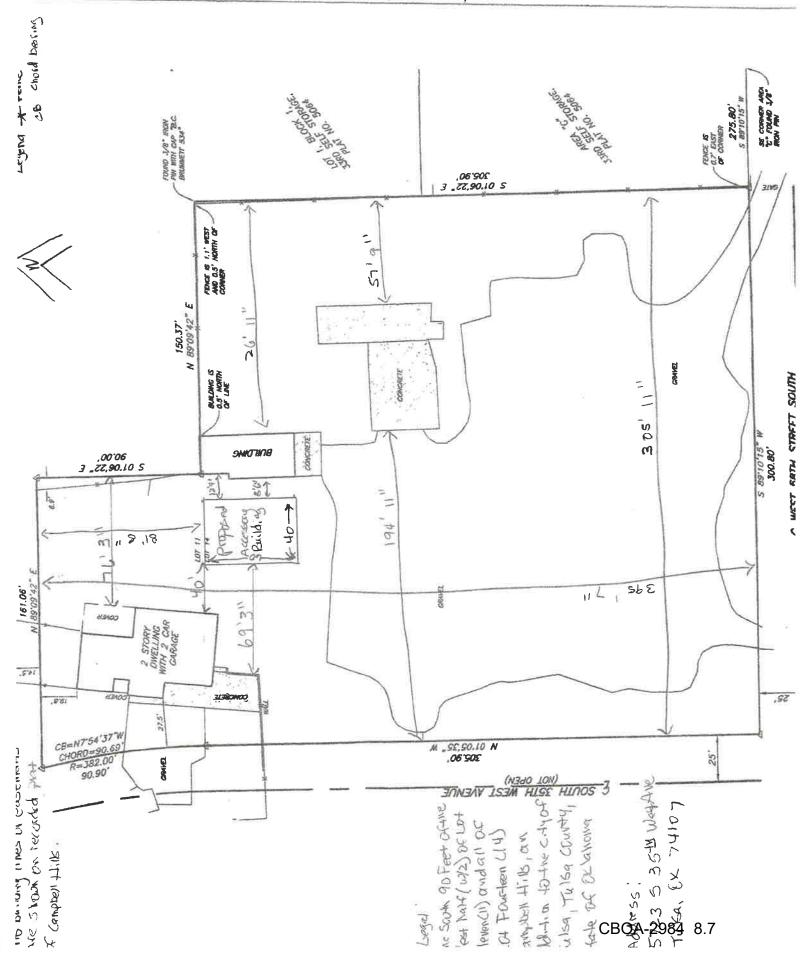




19-12 33

Note: Graphic overlays may not precisely align with physical features on the ground.





From: Leslie Davis <rdavis153@cox.net>
Sent: Saturday, July 09, 2022 11:28 AM

**To:** Kkeith@tulsacounty.org; dist2@tulsacouncil.org; Hoyt, Jay

Cc: Leslie Davis; bcreagle@att.net

Subject: FW: Board of Adjustment Case Number CBOA-2984 meeting Tuesday7-19-2022 1:30

p.m.

Attachments: Scan\_20220709 (4).pdf

Subject: Board of Adjustment Case Number CBOA-2984 meeting Tuesday7-19-2022 1:30 p.m.

Karen Keith – District 2 Tulsa County Commissioner Jennie Richardson Cue – District 2 Tulsa City Councilor

I would like to invite our Commissioner and Councilor to come to the Board of Adjustment meeting.

Please see email dated 7-8-22 below to Mr. Hoyt and attached mailing from the Tulsa County Board of Adjustments. This applicant has ignored the order in 2007 where the board ruled against the applicant that they could not operate a business in an RS district. The previous Tulsa County Commissioner (Randi Miller) was present at that meeting. Now the business seems to be expanding. They have already built the building they are seeking a variance for and has already removed the house referenced on his plans from the property. On this parcel of land there is no longer a residential house on it, only numerous large Semi trucks. The person seeking the variance lives in Jenks.

Thank you in advance for your help or guidance.

The meeting is on July 19 at 1:30 p.m.

Leslie Davis 918-519-7641 Rdavis153@cox.net

From: Leslie Davis

Sent: Friday, July 8, 2022 5:30 PM

To: jhoyt@incog.org

Cc: bcreagle@att.net; Leslie Davis

Subject: Board of Adjustment Case Number CBOA-2984 meeting Tuesday7-19-2022 1:30 p.m.

Hello Mr. Hoyt.

We received a copy of a letter - Case number CBOA-2984 with reference to Mr. Brady seeking a variance for a detached accessory building in an RS district to be greater than 750 of the floor area. Mr. Brady's hand written plans are a little misleading. They show a 2 story dwelling with 2 car garage and no building as requested before the board. The house has been demolished from the property and there is a building approximately 40 by 60 already built on the property.

We ask what this building is going to be used for?

The person requesting this variance lives in Jenks and does not live on the property. I don't see a residential dwelling at all on this property. Randi Miller the former Tulsa County Commissioner before Karren Keith, had issued an order in 2007 ruled that no business could be permitted at this address.

The picture provided does not reflect the missing house or the increased number of trucks or the already constructed building.

Can you help me get answers to these questions.

What is the building going to be used for?

How is he allowed to operate a business in an RS District even trying to expand when he was ordered to stop in 2007 when this was brought before the board?

I would call or email Mr. Brady direct but I don't know how it would be received since the 2007 ruling was against him and for the neighbors. (Thank goodness for Randi Miller on this one for looking out for the neighbors in an RS district.) My phone number is 918-519-7641

I will look forward to you call or email.

Email: Rdavis153@cox.net Email: BcReagle@att.net

Thank you Leslie Davis, Milford and Bonnie Reagle



Case Number: CBOA-2985

Hearing Date: 07/19/2022 1:30 PM

## **Case Report Prepared by:**

**Jay Hoyt** 

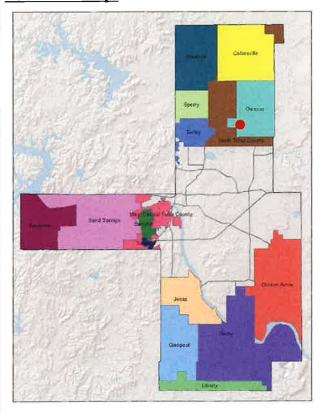
## **Owner and Applicant Information:**

**Applicant:** Thomas Lueb

**Property Owner: COOPER, CASSANDRA** 

<u>Action Requested</u>: Use Variance to allow Use Unit 11, offices and Studios, to permit a laser and engraving studio in a AG District (Sec.1211)

### **Location Map:**



## **Additional Information:**

**Present Use: AG** 

Tract Size: 2.14 acres

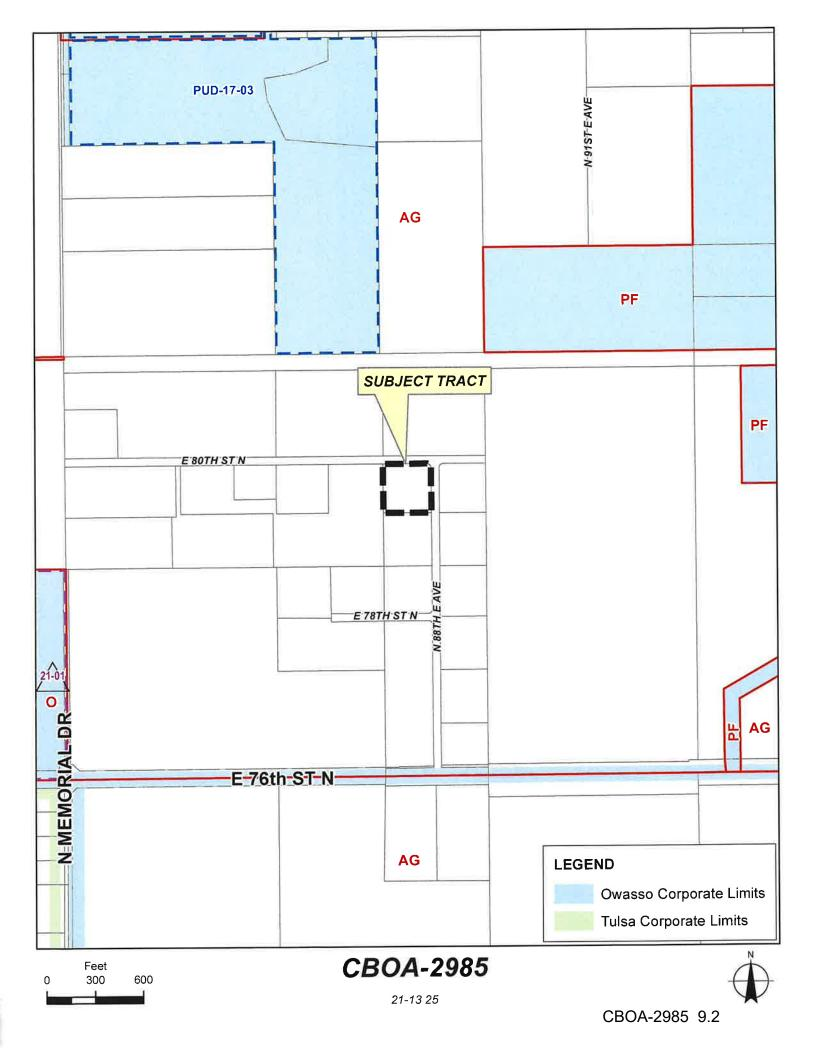
Location: 7940 N 88 AV E

**Present Zoning: AG** 

Fenceline/Area: Owasso

Land Use Designation: Residential

Tulsa County Comprehensive Land Use Plan



## TULSA COUNTY BOARD OF ADJUSTMENT CASE REPORT

**CASE NUMBER: CBOA-2985 TRS:** 1325 **CASE REPORT PREPARED BY:** Jay Hoyt **CZM:** 17 **HEARING DATE:** 07/19/2022 1:30 PM **APPLICANT:** Thomas Lueb ACTION REQUESTED: Use Variance to allow Use Unit 11, offices and Studios, to permit a laser and engraving studio in a AG District (Sec.1211) ZONED: AG **LOCATION: 7940 N 88 AV E** FENCELINE: Owasso TRACT SIZE: 2.14 acres PRESENT USE: AG **LEGAL DESCRIPTION:** LT 1 BLK 2, KAUFFMAN VIEW ESTATES Tulsa County, State of Oklahoma **RELEVANT PREVIOUS ACTIONS:** None Relevant ANALYSIS OF SURROUNDING AREA: The subject tract is zoned AG and is surrounded by AG zoning containing single-family residences. **STAFF COMMENTS:** The applicant is before the Board requesting a Use Variance to allow Use Unit 11, offices and Studios, to permit a laser and engraving studio in a AG District (Sec.1211). The applicant intends to operate a laser engraving studio on the subject lot. No storefront or direct sales is intended on the property itself. The applicant provided stated that they are requesting the variance on the property to allow the construction of a 30' X 40' building and operate a laser engraving business. If inclined to approve, the Board may consider any condition it deems necessary and reasonably related to the request to ensure that the proposed accessory building is compatible with and non-injurious to the surrounding area. Sample Motion: "Move to \_\_\_\_\_ (approve/deny) Use Variance to allow Use Unit 11, offices and Studios, to permit a laser and engraving studio in a AG District (Sec.1211) Finding the hardship to be \_\_\_\_\_.

Finding by reason of extraordinary or exceptional conditions or circumstances, which are peculiar to the land, structure or building involved, the literal enforcement of the terms of the Code would result in unnecessary hardship; that such extraordinary or exceptional conditions or circumstances do not apply

generally to other property in the same use district; and that the variance to be granted will not cause substantial detriment to the public good or impair the purposes, spirit, and intent of the Code, or the Comprehensive Plan."








21-13 25

Note: Graphic overlays may not precisely align with physical features on the ground.

Aerial Photo Date: 2020/2021







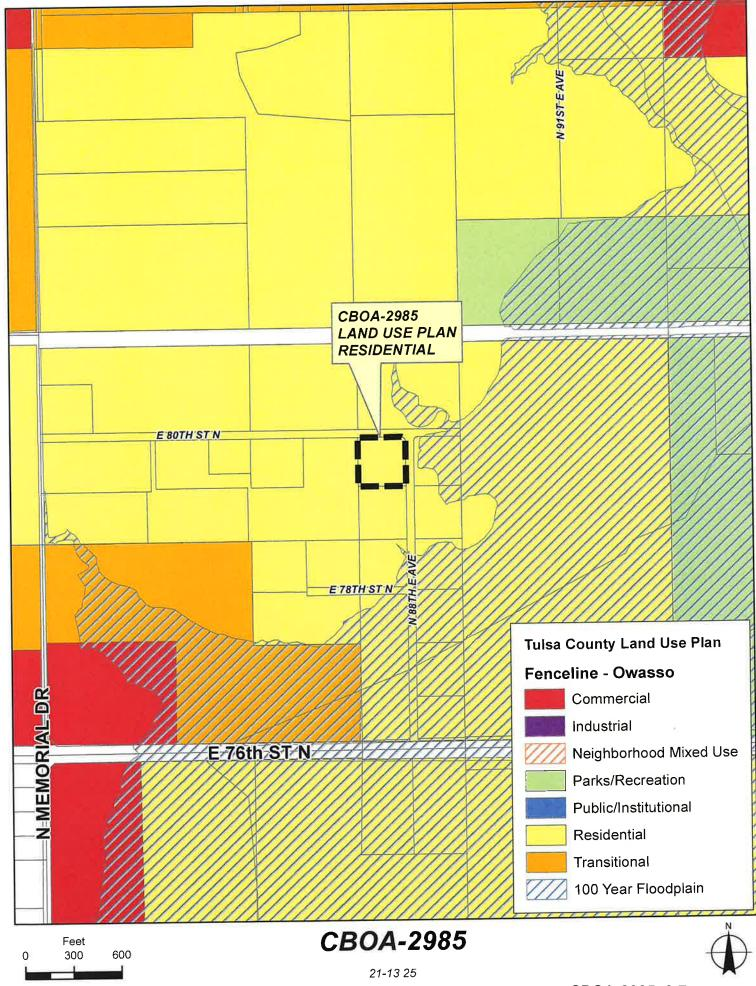


21-13 25

Note: Graphic overlays may not precisely align with physical features on the ground.







#### PROFESSIONAL LAND SURVEYOR'S INSPECTION PLAT FOR MORTGAGE LOAN PURPOSE

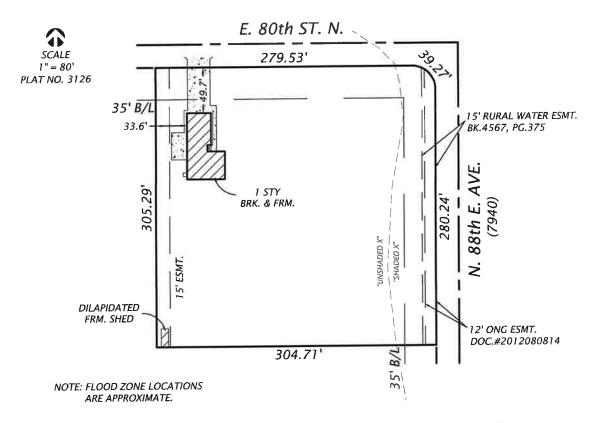


2023 West 111th Street Jenks, OK. 74037 OFFICE (918)640-4162 FAX (918)894-5248 darrellbible@gmail.com

Order No. 1609027 Client: Allegiance Title & Escrow LLC Borrower: Cassandra D. Cooper File Number: 16-1324 Lender: Associated Mortgage Corporation

#### Legal Description

Lot One (1), Block Two (2), KAUFFMAN VIEW ESTATES, an Addition in Tulsa County, State of Oklahoma, according to the recorded Plat thereof.



7. Right of Way Easement granted to the Public Service Company of Oklahoma recorded in Book 3896 at Page 604 does not apply to or affect subject property.

SUBJECT PROPERTY LIES WITHIN FLOOD ZONE "SHADED" AND "UNSHADED X" AS SHOWN ON FIRM MAP#400462 0120L, DATED 10/16/12

Property address: 7940 North 88th East Avenue, Owasso, Oklahoma

#### SURVEYORS STATEMENT

I DARRELL BIBLE PROFESSIONAL LAND SURVEYOR DO HEREBY STATE THAT IN MY PROFESSIONAL OPINION, THE ABOVE INSPECTION PLAT SHOWS THE DWELLING AS LOCATED ON THE PREMISES DESCRIBED, THAT IT IS ENTIRELY WITHIN THE DESCRIBED TRACT BOUNDARIES AND THERE ARE NO ENCROACHMENTS THEREON BY VISIBLE PERMANENT IMPROVEMENTS, EXCEPT AS INDICATED, FENCING NOT SHOWN: THAT THE ABOVE INSPECTION PLAT SHOWS ALL RECORDED PLAT EASEMENTS AND OTHER SUCH EASEMENTS WHICH HAVE BEEN DISCLOSED BY A CURRENT TITLE OPINION OR BY COMMITMENT FOR TITLE INSURANCE AND COPIES THEREOF PROVIDED TO US; THAT THIS INSPECTION PLAT WAS PREPARED FOR IDENTIFICATION ONLY FOR THE MORTGAGEE AND IS NOT A LAND OR BOUNDARY LINE SURVEY. THAT NO PROPERTY CORNERS WERE SET, AND IS NOT TO BE USED OR RELIED UPON, FOR THE ESTABLISHMENT OF FENCE, BUILDING, OR OTHER IMPROVEMENTS. THAT UNDERGROUND UTILITIES WERE NOT FIELD LOCATED AND THEREFORE ARE NOT SHOWN ON THIS INSPECTION PLAT UNLESS SPECIFICALLY REQUESTED BY THE CLIENT, THAT THIS INSPECTION PLAT WAS PREPARED SOLELY FOR THE CLIENT LISTED WAYN AND MAY NOT BE USED FOR ANY SUBSEQUENT LOAN CLOSING, REFINANCE, OR OTHER TRANSACTION; AND THAT NO RESPONSIBILITY OR LIABILITIES ASSUMED HEREIN OR HEREBY TO THE PRESENT OR FUTURE LAND OWNER OR OCCUPANT. BURIED SERVICE CABLE LOCATIONS ARE APPROXIMATE,

CALL OKIE BEFORE DIGGING 1-(800)-522-8543

B/L=Building Line U/E=Utility Esmt.

R/W=Right of Way

D/E=Drainage Esmt.

B/E=Buried Tele. & Elec. Cable Esmt.

Darrell Bible

OKLAHOMA REGISTERED

LAND SURVEYOR NO. 1731 CA #6588 EXPIRES 6/30/2018 Final: 10/3/2016

DARRELL BIBLE

1731

OK L AHOM

From:

randy.g@endisco.com

Sent:

Monday, June 13, 2022 11:43 AM

To:

Hoyt, Jay

Cc:

thomas@tclaserdesigns.com

Subject:

VARIANCE ON ZONING CODE. REF: THOMAS LUEB

Jay Hoyt,

I am a neighbor of Thomas Lueb who lives on 88<sup>th</sup> E. Avenue in Owasso. He is seeking a variance in the AG zoning so that he can start a laser engraving business on his property. He has my approval to do so, providing that the zoning variance will not affect the AG zoning on my property now or in the future. Per our phone conversation on 6/13/22, you stated that the variance would not have any affect on the AG zoning. Case #CBOA-2985.

Randy Gorrell 8601 E. 80<sup>th</sup> St. North Owasso, Ok. 74055

From:

Chris Smith < Chris. Smith@elynxtech.com>

Sent:

Tuesday, June 14, 2022 1:21 PM

To:

Hoyt, Jay

Subject:

Case# CBOA-2985 Thomas Lueb

Good Afternoon Mr. Jay Hoyt,

I am reaching out concerning Case# CBOA-2985 for Thomas Lueb, I am in totally agreement with him having a business on his property. I have no concerns with him moving forward with his building. If you have any questions please feel free to reach out.

Thank you,

Chris D. Smith

@ eLynx

Accounting Manager (918) 496-8500 (Main) (918) 496-8600 (Fax)

chris.smith@elynxtech.com

From:

Jennifer Smith < jennsmith 1899@gmail.com>

Sent:

Thursday, July 07, 2022 12:24 PM

To: Subject: Hoyt, Jay; esubmit Case # CBOA-2985

I am writing in regards to my neighbor Thomas Lueb on having a laser and engraving studio at his property. I am perfectly fine with him having this studio at 7940 N. 88 E AV I will not be able to attend but wanted you to know that I support this

Thank you and if you have any questions, please do not hesitate to reach out to me

Jennifer Smith 8440 E 80th St N Owasso, OK 74055 918-706-8248

Jennifer